# Geological Time Scale: A Window To Spatiotemporal Episodes In The History Of The Earth

Sandeep Vansutre<sup>1</sup>, S D Deshmukh<sup>2</sup>, Farhaan Ahmad<sup>1</sup>

<sup>1</sup>(Department Of Geology, Govt. Npg College Of Science, Raipur, India) <sup>2</sup>(Department Of Geology, Govt. V.Y.T. P.G College, Durg, India)

#### Abstract:

Geological time scale is an attempt to put the past geological events in an order. The present article aims at achieving this order with the correlation of this interdependent events in the past. Subjective explanation of the correlations of interdependent and interrelated events may become lengthy and quite descriptive. All these events on the Earth are put forward in a framework of structural outline, in correspondence to the geological age and age in million years to portray a clear picture of this complex phenomena.

Key Word: Time scale ; interdependent events ; structural framework ; geological age ; portray.

Date of Submission: 14-07-2024 Date of Acceptance: 24-07-2024

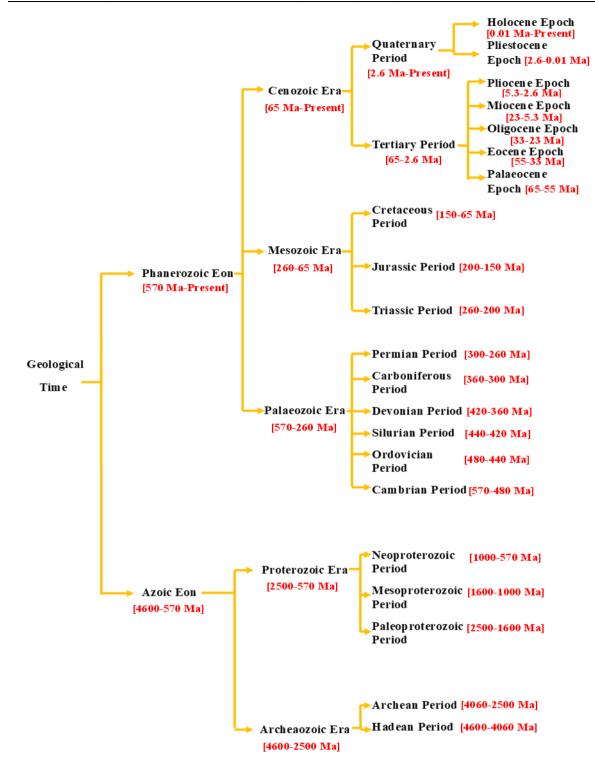
#### I. Introduction

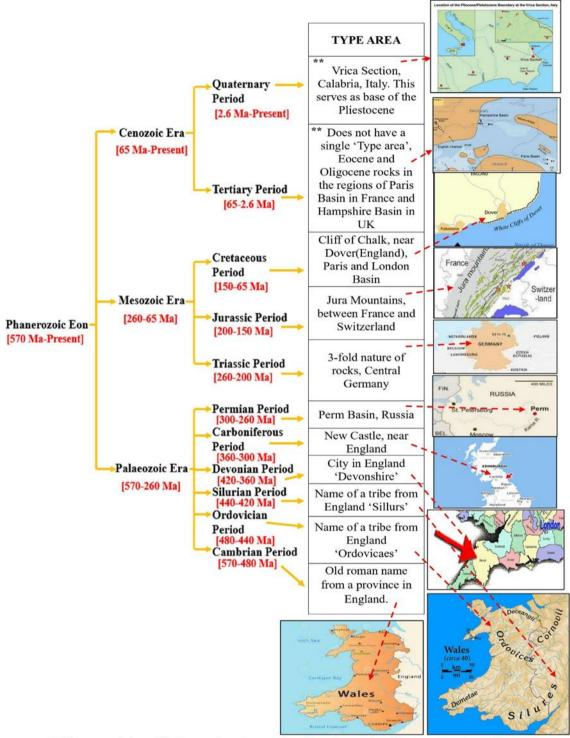
Nicolaus Steno (1638-1686) introduced basic principles of stratigraphy, the study of layered rocks. By noting the relationships of different rock units, he described two basic geologic principles. He first stated that sedimentary rocks are laid down in a horizontal manner, and the second stated that younger rock units were deposited on top of older rock units. The geologic time scale is the "calendar" for events in Earth history. It subdivides time lapsed in the history of the Earth into named units of abstract time called—in descending order of duration—eons, eras, periods, epochs, and ages.

The enumeration of these geologic time units is based on stratigraphy, which is the correlation and classification of rock strata. One of the most widely used standard charts showing the relationships between the various intervals of geologic time is the International Chronostratigraphic Chart, which is maintained by the International Commission on Stratigraphy (ICS).

#### Geological Time Scale Eon Period Epoch Era Holocene Ouaternary Pliestocene 2 6 14 Pliocene Cenozoic Miocene Tertiary Oligocene Eocene Palaeocene Cretaceous Phanerozoic Mesozoic Jurassic Triassic Permian Carboniferous Devonian Palaeozoic Silurian Ordovician Cambrian Neoproterozoic Mesoproterozoic Proterozoic Palaeoproterozoic Azoic Archean Archeaozoic Hadean

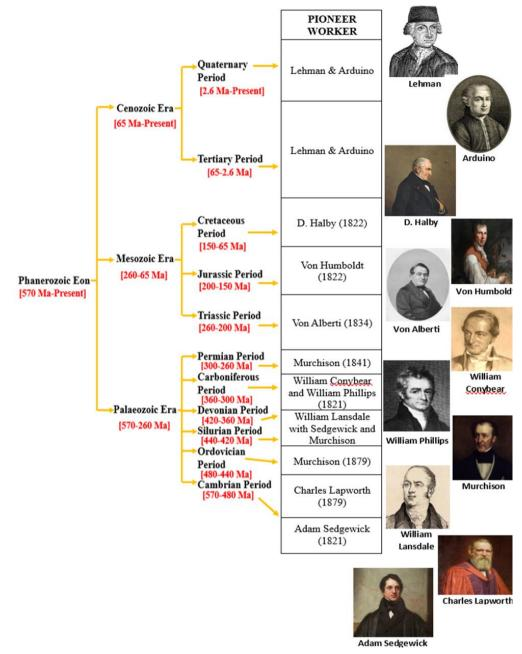
#### II. Classification of Geological Time





III. Type Area To Deduce Periods In Geological Time Scale

\*\*The nomenclature of tertiary and quaternary is not based on rocks of type area or place of type area but these terminologies are assigned in geological time scale on the basis of time fractions of the period.



IV. Pioneer Workers For Denoting Periods In Geological Time Scale

# V. Geological Time Scale And Palaeogeography

What was there before Pangea:-

A number of studies have been carried out on this topic, but the authors are of the opinion that paleogeographical reconstruction of continents cannot be confined to the brackets of geological time periods due to lack of conclusive robust data but the reconstruction of supercontinents from late Archean to Pre Pangea according to Condie has been illustrated in the table given below.

- Continental drift might have also been existed in the times of earlier to Triassic too, but since not much evidences are found, we can only predict the existence of Continents.
- Evidences showing Pre-Triassic drifts are: -
- The orogenies formed such as Caledonian Orogeny, Algoman Orogeny, Pan-African Orogeny, etc. are a result of continental collision.
- As Earth's magnetic field changes orientation over geologic time, magnetic signatures recorded in magnetized grains in some rocks allow geoscientists to retrace the movements of continents.
- Sedimentation in proto-geosynclines on the margins of continents.

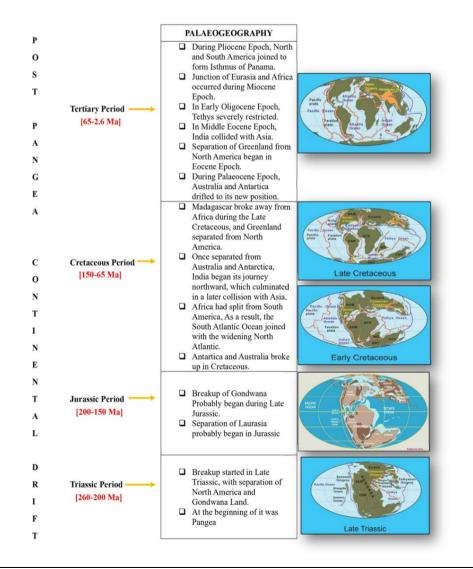
What happened after breakup of Pangea: -

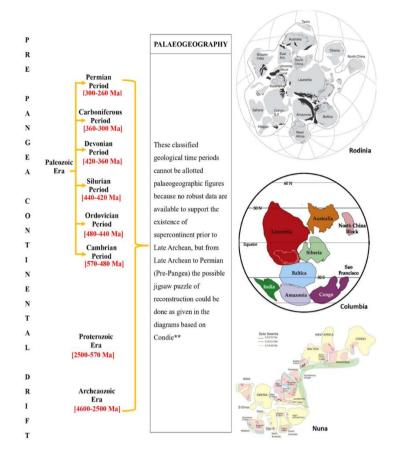
• Continental Drift: - Wegener's **continental drift** hypothesis stated that the continents had once been joined to form a single supercontinent.

Wegener proposed that the supercontinent, **Pangaea**, began to break apart 200 million years ago '**Post Triassic'** and form the present landmasses.

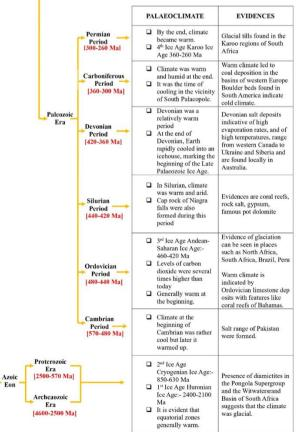
Continental drift was originally proposed by Alfred Wegener, a German meteorologist, in 1912.

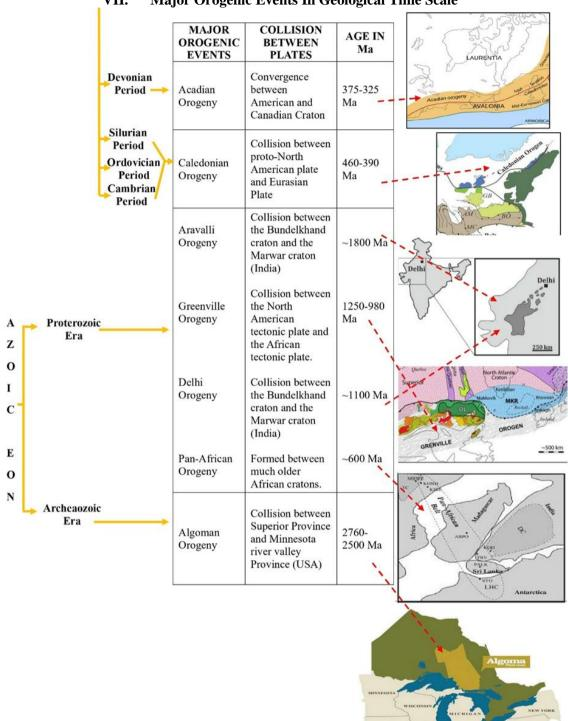
- Wegener's Post Triassic Continental Drift idea was supported by:
- $\circ$  the fit of the continents
- $\circ$  the distribution of fossils
- $\circ$  a similar sequence of rocks at numerous locations
- o ancient climates
- o Glacial evidence
- $\circ$  the apparent wandering of the Earth's pole.
- Wegener used his observations to hypothesize that all of the present-day continents were once part of a single supercontinent called Pangaea.
- Species: -
- o Fossils of the same species were found on several different continents.
- Wegener proposed that the species dispersed when the continents were connected and later carried to their present positions as the continents drifted apart.
- Rock Sequences
- o Presence of Rock sequences in South America, Africa, India, Antarctica, and Australia very similar.
- $\circ$  Wegener showed that the same rock sequences occur at each of these localities.
- o Wegener proposed that the rock layers were made when all the continents were part of Pangea.





# VI. Palaeoclimate In Geological Time Scale

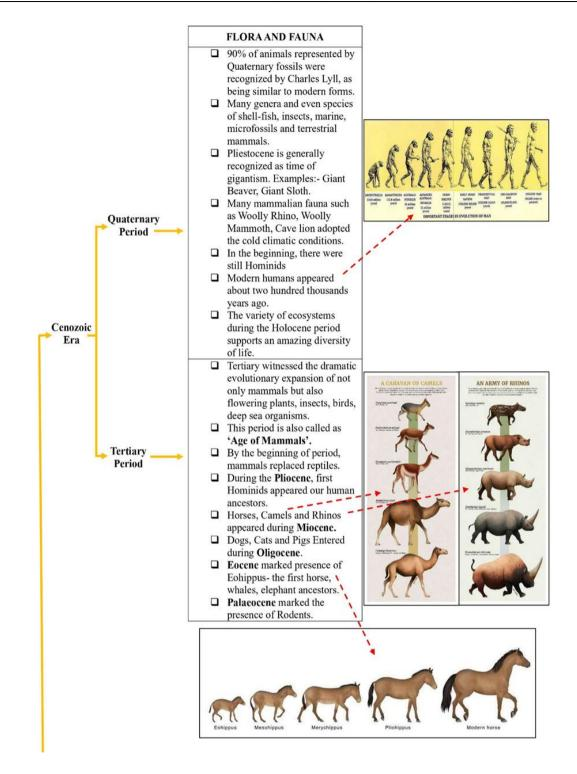


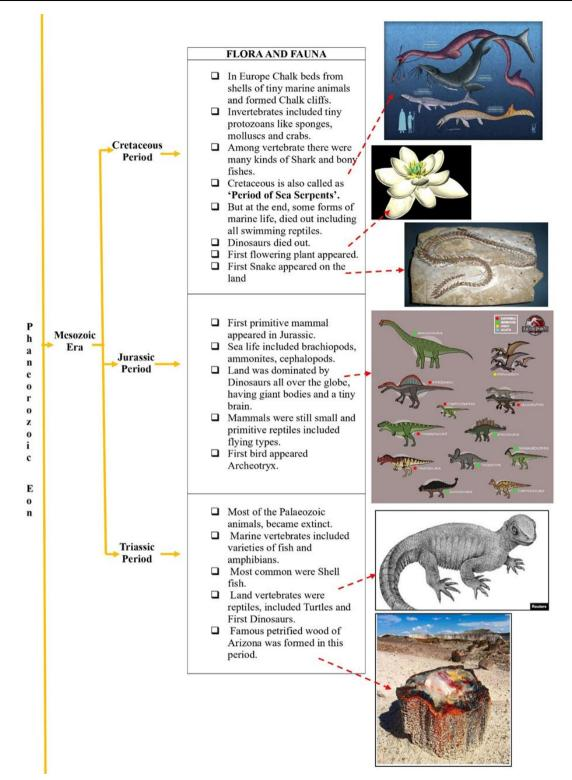


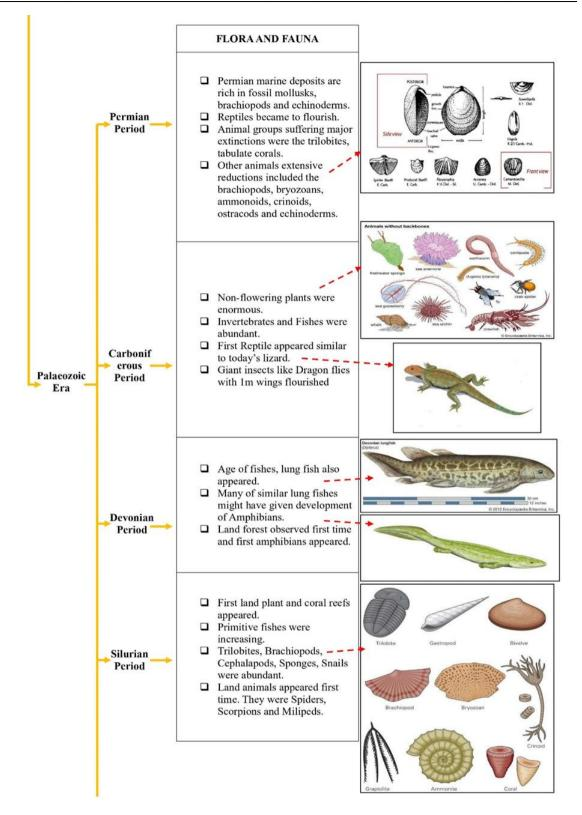
### VII. Major Orogenic Events In Geological Time Scale

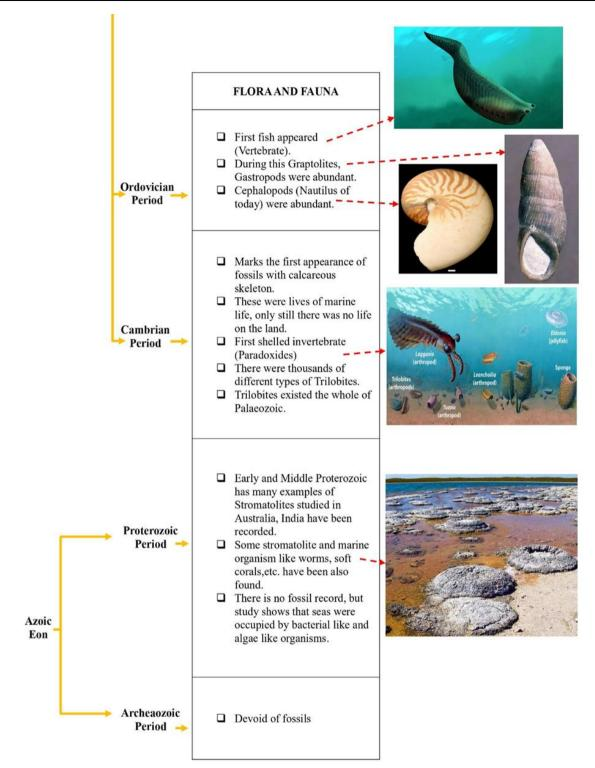
<ul> <li>Glaciation took place during this Quaternary Ice Age and continues till the present day.</li> <li>Nearly 30% area of Earth was covered by ice sheets and glaciers.</li> <li>Cenozoic Ice Age:-2.58 MY-Present</li> </ul>	In the Northern Hemisphere, vast areas were indeed covered with ice. Expansion of the Antarctic ice sheets
<ul> <li>At the end of Pliocene, Ice Age began.</li> <li>Cooling trend continued in Miocene</li> </ul>	Ice Age evidences are glaciation in the poles.
<ul> <li>During Oligocene, permanent ice began to develop.</li> <li>During Eocene, Earth entered a period of cooling.</li> <li>During the Palaeocene, Climate</li> </ul>	Warm climate was caused by the dissolution of methane hydrates on the ocean floor.
<ul> <li>The climate of the Cretaceous Period was much warmer than at present.</li> <li>Temperatures were lower at the beginning of the period, rising to a maximum in the mid- Cretaceous and then declining slightly with time</li> </ul>	Occurrence of evaporites from Western China,Thailand,Laos,etc. indicate an arid climate.
An warm and arid belt existed on the western side of Pangea, while more- humid conditions existed in the east.	Fossils of warm-adapted plants such as Conifers,Cycads suggest an expanded arid tropical zone.
The climate was generally arid.	Several indicators of an arid climate: red sandstones and shales that contain few fossils, lithified dune deposits with cross-bedding, salt pseudomorphs in marls, mudcracks, and evaporites.
	<ul> <li>Cooling trend continued in Miocene.</li> <li>During Oligocene, permanent ice began to develop.</li> <li>During Eocene, Earth entered a period of cooling.</li> <li>During the Palaeocene, Climate was warm.</li> <li>The climate of the Cretaceous Period was much warmer than at present.</li> <li>Temperatures were lower at the beginning of the period, rising to a maximum in the mid-Cretaceous and then declining slightly with time</li> <li>An warm and arid belt existed on the western side of Pangea, while more-humid conditions existed in the east.</li> <li>The climate was</li> </ul>

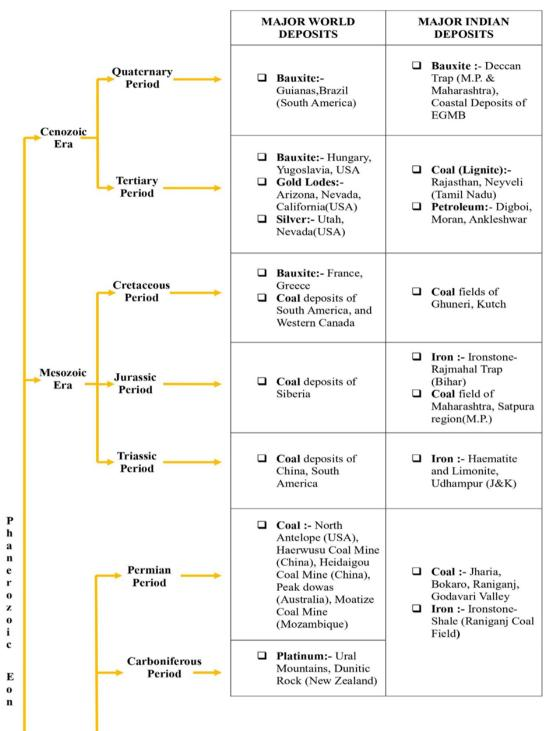
# VIII. Evolution Of Life



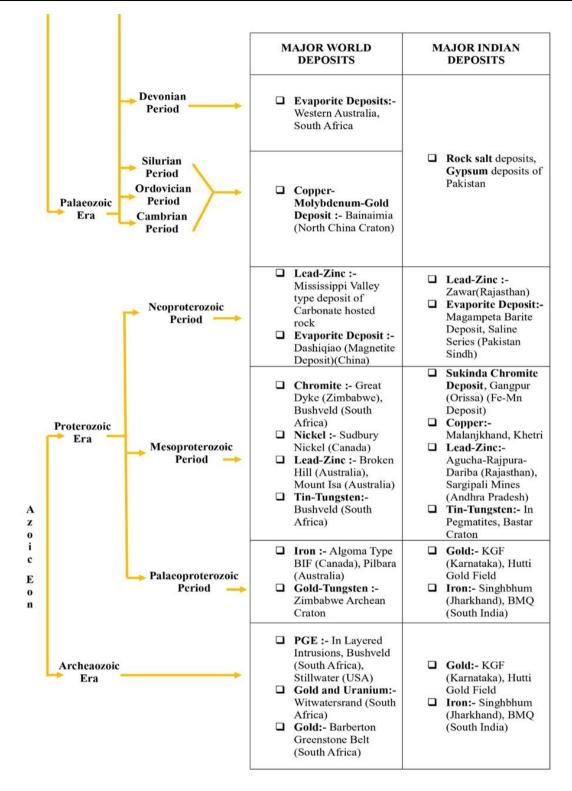


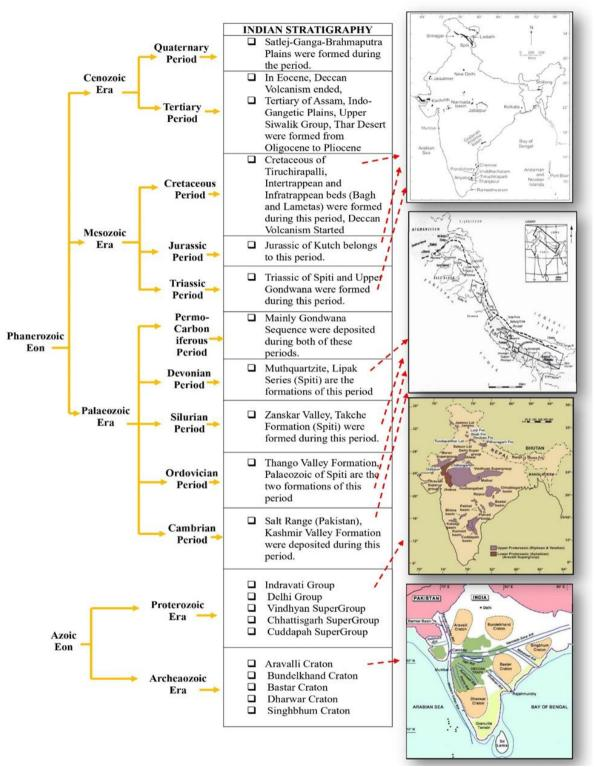






IX. Major Economic Deposits In Geological Time Scale





## X. Indian Stratigraphy And Geological Time Scale

#### **XI. Discussion And Conclusion**

Geological Time scale is a systematic arrangement of geological history and different events that took place in the Earth's history. As Henry Adams tongue-in-cheeks assertion goes 'Anarchy is a law of nature and order is a dream of man'. Geological time scale is an attempt to put the past events in an order and if this is augmented with pictorial representation it becomes self-explanatory and easily understandable. This article is an attempt to portray geological history complemented with relevant illustrations so that it gives a complete and memorable picture of spatiotemporal panorama of episodes in the history of the Earth.

#### XII.Acknowledgement

The authors are thankful to the Principal, Govt. NPG Science College, Raipur (C.G.) and Principal, Govt. V.Y.T. PG Autonomous College, Durg (C.G.) for their encouragement. Thanks are due to all the known and unknown researchers who have enriched the understanding about history of the Earth in one way or the other. Thanks are also due to the queries raised by the students in the class room.

#### References

- Allison, P.A., And Briggs, D.E.G., 1993, Exceptional Fossil Record: Distribution Of Soft-Tissue Preservation Through The Phanerozoic: Geology, V. 21, No. 6, P. 527–530
- [2]. Brent Dalrymple, G., 1994, The Age Of The Earth: Stanford University Press.
- [3]. Burleigh, R., 1981, W. F. Libby And The Development Of Radiocarbon Dating: Antiquity, V. 55, No. 214, P. 96–98.
- [4]. Buschbach, T. C., 1964, Cambrian And Ordovician Strata Of Northeastern Illinois: Illinois State Geological Survey Report Of Investigations 218, 90 P.
- [5]. Condie, Kent C. 2011, The Supercontinent Cycle; Chapter 8; Earth As An Evolving Planetary System; P. 317-332; Elsevier Academic Press
- [6]. Http://Www.Structuralgeology.50webs.Com/Pagea27.Htm
- [7]. Http://Www.World-Maps-Guides.Com/Maps/Newcastle\_Maps.Html
- [8]. Https://Courses.Eas.Ualberta.Ca/Eas421/Lecturepages/Orogens.Html
- [9]. Https://En.Wikipedia.Org/Wiki/Geologic\_Time\_Scale
- [10]. Https://En.Wikipedia.Org/Wiki/Ordovices
- [11]. Https://Geo.Libretexts.Org/Bookshelves/Geology/Mineralogy\_(Perkins\_Et\_Al.)/09%3a\_Ore\_Deposits\_And\_Economic\_Minerals
- [12]. Https://Geology.Lafayette.Edu/2022/09/02/Blakey-Paleogeographic-Maps/
- [13]. Https://Handwiki.Org/Wiki/Supercontinent\_Cycle
- [14]. Https://Issc.Uni-Graz.At/
- [15]. Https://News.Uchicago.Edu/Explainer/Origin-Life-Earth-Explained
- [16]. Https://Opengeology.Org/Historicalgeology/Case-Studies/Taconian-Orogeny/
- [17]. Https://Opengeology.Org/Historicalgeology/Case-Studies/Western-Mesozoic-Orogenies/
- [18]. Https://Opengeology.Org/Textbook/7-Geologic-Time/
- [19]. Https://Personal.Utdallas.Edu/~Rjstern/Pdfs/Panafricanorogeny.Pdf
- [20]. Https://Rock.Geosociety.Org/Net/Documents/Gsa/Timescale/Timescl.Pdf
- [21]. Https://Stratigraphy.Org/Subcommissions
- [22]. Https://Www.Britannica.Com/Place/Devon
- [23]. Https://Www.Britannica.Com/Science/Paleogeography
- [24]. Https://Www.Dnr.Sc.Gov/Geology/Pdfs/Education/Geologic%20time.Pdf
- [25]. Https://Www.Getthedata.Com/Dover/Where-Is-Dover
- [26]. Https://Www.Lyellcollection.Org/Doi/Full/10.1144/Sp483-2019-20
- [27]. Https://Www.Newscientist.Com/Article/Dn17453-Timeline-The-Evolution-Of-Life/
- [28]. Https://Www.Researchgate.Net/Figure/Distribution-Of-The-Proterozoic-Basins-In-India\_Fig1\_359369053
- [29]. Https://Www.Researchgate.Net/Figure/Geological-Map-Of-The-Triassic-And-Jurassic-Sediments-In-The-Region-Of-Luda-Kamchia-River\_Fig2\_279415399
- [30]. Https://Www.Researchgate.Net/Figure/Location-Of-The-Kizel-Coal-Basin-A-Russian-Federation-B-Perm-
- Region\_Fig1\_318085316
- [31]. Https://Www.Researchgate.Net/Figure/Palaeogeographic-Setting-Of-The-Hampshire-And-Paris-Basins-In-The-Middle-Eocene-Br\_Fig1\_277817187
- [32]. Https://Www.Researchgate.Net/Figure/The-Grenville-Orogen-And-Its-Foreland-In-The-North-Atlantic-Region-Crustal-Protolith\_Fig3\_316120384
- [33]. Https://Www.Sciencedirect.Com/Topics/Earth-And-Planetary-Sciences/Alpine-Orogeny
- [34]. Https://Www.Wikidata.Org/Wiki/Q178611
- [35]. Https://Www.Wikiwand.Com/En/Algoman\_Orogeny
- [36]. Mosher, L.C., 1968, Triassic Conodonts From Western North America And Europe And Their Correlation: J. Paleontol., V. 42, No.4, P. 895–946
- [37]. Oberthür, T., Davis, D.W., Blenkinsop, T.G., And Höhndorf, A., 2002, Precise U–Pb Mineral Ages, Rb–Sr And Sm–Nd Systematics For The Great Dyke, Zimbabwe—Constraints On Late Archean Events In The Zimbabwe Craton And Limpopo Belt: Precambrian Res., V. 113, No. 3–4, P. 293–305.
- [38]. Valley, J.W., Peck, W.H., King, E.M., And Wilde, S.A., 2002, A Cool Early Earth: Geology, V. 30, No. 4, P. 351–354.
- [39]. Wilde, S.A., Valley, J.W., Peck, W.H., And Graham, C.M., 2001, Evidence From Detrital Zircons For The Existence Of Continental Crust And Oceans On The Earth 4.4 Gyr Ago: Nature, V. 409, No. 6817, P. 175–178
- [40]. Winchester, S., 2009, The Map That Changed The World: William Smith And The Birth Of Modern Geology: Harpercollins