The Utilization of Enso Information to Evaluate Pranata Mangsa Farming Calendar as an Effort to Climate Change Adaptation

Maria Natalia Pratiwi¹, Sumani², Komariah³

¹ (Undergraduate Student of Study Program of Agrotechnology, Faculty of Agriculture, University of Sebelas Maret (UNS) in Surakarta, Indonesia)

² (Co-Author; Member of Research Group: Climate Change and Management of Land Resources University of Sebelas Maret (UNS) in Surakarta, Indonesia; and Member of Research Group: Environmental Research Center, University of Sebelas Maret (UNS) in Surakarta, Indonesia)

³ (Member of Research Group: Climate Change and Management of Land Resources University of Sebelas Maret (UNS) in Surakarta, Indonesia)

Abstract: Food self-sufficiency which is intensified announced by ignoring the climate change phenomenon could be impact on cropping systems and crop yields. One of the steps that can be taken is to return to local wisdom, such as pranata mangsa. This study aimed at analyzing the relationship of ENSO with local weather dynamics and pranata mangsa, then to evaluate the pranata mangsa. The experiment was conducted in June until December 2014 in the Pucangmiliran Village (Tulung District), Karangpandan Village (Karangpandan District) and Pereng Village (Mojogedang District) with descriptive exploratory survey methods. Data analysis was used correlation test. The types of data that are used are primary and secondary data which were obtained through observation and interviews as well as from related institution. ENSO had a small effect on precipitation and pranata mangsa, while precipitation has a close relationship with pranata mangsa, therefore pranata mangsa evaluation is based on precipitation.

Keywords: climate change, local weather, precipitation

I. Introduction

Food self-sufficiency which is intensified announced by the government in the Strategic Plan of the Indonesian Ministry of Agriculture in 2010-2014 (Indonesian Ministry of Agriculture 2013) without considering the dynamics of global climate change can have an impact on cropping systems and crop yields. ^[1] The agricultural sector is the most threatened, suffering and vulnerable to climate change especially due to water (excess or shortage) stress (BBSDLP 2011). ^[2] Therefore, one effort to do is return to the local wisdom of the local community, in this case is the pranata mangsa. Pranata mangsa is local wisdom in the Java community to read the signs of nature to determine the calculation of the season which is useful for managing agricultural land (Fidiyani and Ubaidillah 2012). ^[3]

According to Miranda et al. (2011), farmers adapt to climate change by planting time shifting strategy, change a variety of plants, changing cropping patterns, changing the place and location of planting, it is based on their experience on climate change which took place gradually. ^[4] According to Simanjuntak et al. (2010), although pranata mangsa is obsolete and not relevant to the current cropping pattern can be evaluated because pranata mangsa was not a rigid pattern. ^[5]

There are many different ways that can be done to modify the pranata mangsa, one of them is by utilizing new information. ENSO (El Nino Southern Oscillation) is one of the main sources of inter-annual variability season and climate in the world. Based on the results of intensive research it is known that this phenomenon occurs because of the interaction between the ocean and atmosphere (Glantz 2001). ^[6] The fluctuations of ENSO events in the Pacific Ocean are highly correlated with rainfall in Indonesia (Aldrian et al. 2007). ^[7] Based on these descriptions, it is necessary to study further how the linkages of ENSO to local weather and pranata mangsa and then evaluate the pranata mangsa related to the utilization of ENSO information.

II. Materials And Methods

The experiment was conducted in June until December 2014 in the Pucangmiliran Village, Tulung District, Klaten Regency $(07^{\circ}35'16.176'')$ SL dan $110^{\circ}37'29.231''$ EL with a height of 302 m above sea level), Karangpandan Village, Karangpandan District $(07^{\circ}36'53.359'')$ SL dan $110^{\circ}04'03.100'')$ EL with a height of 566 m above sea level) and Pereng Village, Mojogedang District $(07^{\circ}32'05.951'')$ SL dan $110^{\circ}00'23.785'')$ EL with a height of 256 m above sea level) Karanganyar Regency, Central Java, Indonesia. The equipment used in the research is local weather gauges, namely ombrometer (precipitation gauge) and thermo-hygrometer (air temperature and humidity) at each site of the research.

This research is a non-experimental which is the variables approach through the local weather conditions such as precipitation, temperature and humidity. This research used a descriptive exploratory survey method which conducted by observation to analyze its relevance with ENSO and evaluate pranata mangsa system calendar. Determination of the location using purposive sampling with data types such as primary and secondary data.

Analysis of data using correlation analysis at the level of 5% to determine the relationship between precipitation and ENSO, and ten daily precipitation in the area with pranata mangsa that have been in scoring in Table 1, and then evaluate the pranata mangsa timing of planting by comparing qualitative descriptive data.

	Table 1. Scoring of criteria in dry, humid and wet months accord	ling to Oldeman
Criteria	Explanation	Scoring
Dry	If ten daily precipitation < 33.3 mm	1
Humid	If ten daily precipitation 33.3 mm until 66.7 mm	2
Wet	If ten daily precipitation > 66.7 mm	3
Source: Dewi 2	005 ^[8]	

Source: Dewi 2005

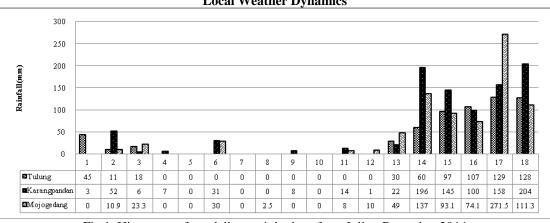
III. Results And Disscusion

Precipitation and ENSO Relationship

Climate is an environmental factor that is closely associated with farming conditions. Agriculture is very dependent on the amount of rainfall that available in the agricultural area. The rainfall is one of the elements of climate that most characterizes the climate in Indonesia, because it has a high diversity and volatile in Indonesia. Every region in Indonesia had different precipitation characteristics. Variability of rainfall in Indonesia is affected by the phenomenon in the Pacific Ocean which is the ENSO (Anisa and Sutikno 2015).^[9] ENSO value was represented by the Oceanic Niño Index (ONI), which is an index to calculating ENSO value. Precipitation and ENSO relationship for the District of Tulung, Karangpandan and Mojogedang presented in Table 2.

	Table 2. Relationship of Precipita	tion and ENSO
District	Pearson Correlation	p-value
Tulung	-0,384*	0,036
Karangpandan	-0,011	0,952
Mojogedang	-0,253	0,362

Explanation: The number which is followed by an asterisk (*) indicates the relationship at the level of 95%. Table 2 shows that the precipitation and ENSO has a negative relationship (inversely). So if the ONI value is higher then the precipitation will be low and so on. But the correlation value indicates that ENSO has little effect on the results of precipitation in the District Tulung, Karangpandan and Mojogedang. This can be occur because of the existence of other local factors that may be influential such as topography, cloud conditions, wind speed, temperature, humidity and other micro-climatic conditions. The greatest correlation value is in the District of Tulung -0.384 with a p-value of 0.036, then the District of Mojogedang -0.253 with p-value 0.362 and the District of Karangpandan -0.011 with p-value 0.952. Distribution of precipitation in an area within a certain timeframe can increase and decrease. The spread and diversity are influenced by various factors such as geography, topography and air flow (Hilario et al. 2009).^[10]



Local Weather Dynamics

Fig 1. Histogram of ten daily precipitations from Juli to Desember 2014

The Utilization Of Enso Information To Evaluate Pranata Mangsa Farming Calendar As An Effort...

In Figure 1 we can see that precipitation was very varied. Each region has a different precipitation even within the scope of the same height. The rainfall is the most important element of the climate in Indonesia because of the diversity and fluctuation is very high both in time and altitude. Hilario et al. (2009), states that the admission of precipitation and the time of occurrence can be different from one region to another region due to many factors.^[10]

District of Karangpandan has the highest ten daily precipitation intensity of 14 ten daily of rain in 18 ten daily observation, while the District of Mojogedang has 12 ten daily rain and District of Tulung 9 ten daily of rain. Galvan et al. (2013), mentions that on a local scale, topographic characteristics largely determine the variation of precipitation in a region.^[11]

Temperature is one of the elements of the climate which has high variability. The temperature can be changed according to the height of an area. The higher of the place, the air temperature would be lower. Ten daily of temperature in each district can be seen in Figure 2.

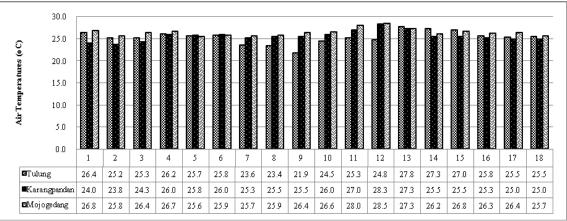


Fig 2. Histogram of ten daily air temperatures from Juli to Desember 2014

In Figure 2 the District of Mojogedang which has a highest average temperature. Handoko (1995), states that the temperature at the earth's surface will be lower with the increasing of latitude as well as the decreasing in temperature according to altitude. The difference in the deployment of temperature vertically in the earth's surface is heating source, so that the higher of place, the temperature will be lower. While on the deployment of temperature according to the location of the latitude, the main energy source comes from tropical regions (between $30^{\circ}LU-30^{\circ}LS$), which is the recipient of the highest solar radiation energy. ^[12]

Humidity is one of the elements in climate that affect agricultural crops. Therefore besides the precipitation and air temperature, need to consider the humidity of an area to determine an appropriate commodity to be planted. Ten daily of air humidity in each district can be seen in Fig. 3.

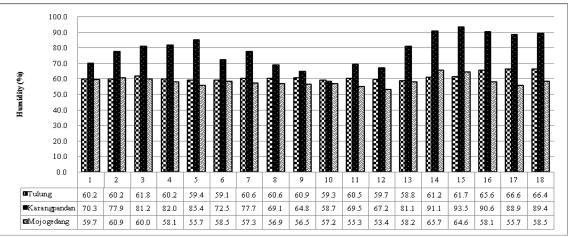


Fig 3. Histogram of ten daily air humidities from Juli to Desember 2014

In figure 3 it can be seen that the District of Karangpandan has a highest ten daily average humidity, then Tulung and Mojogedang. Handoko (1995) states that the humidity at a place depends on the temperature which determines the capacity of air to hold the moisture and the actual moisture content. The actual moisture

content is determined by the availability of water and energy to vaporize it. If the area is wet and hot, then evaporation is huge and the humidity is high. Whereas the mountainous areas in Indonesia generally have high humidity due to low temperature, so that the capacity of air to hold the water vapor is relatively small, ^[12] Karangpandan was included to mountainous areas that have low temperature so that the air humidity is high.

Evaluation of Pranata Mangsa

The availability of water for plants depends on the presence or absence of water that can be derived from direct precipitation, water sources and availability of irrigation. Therefore, information about cropping patterns will change according to the availability of water. The relationship of precipitation and pranata mangsa can be seen in Table 3.

Table 3. Relationship of precipitation and pranata mangsa											
District	Pearson Correlation	p-value									
Tulung	0,839**	0,000									
Karangpandan	0,781**	0,000									
Mojogedang	0,794**	0,000									

Explanation: The number which is followed by an asterisk (*) indicates the relationship at the level of 95%. In table 3 it can be seen that District of Tulung has the highest results of Pearson correlation that is 0.839, Mojogedang 0.794, Karangpandan 0.781 and p value 0,000 (less than $\alpha = 0.01$) for each district, which means the relationship between ten daily of precipitation criteria with pranata mangsa on each district is very close. Therefore it can be concluded that precipitation can be used as indicators to evaluate the pranata mangsa. Evaluation of pranata mangsa farming calendar is done by descriptive analysis. In this research, ENSO shown to have a low impact on the formation of local climate in Indonesia, especially in District of Tulung, Karangpandan and Mojogedang due to the larger influence from the local weather such as rainfall, temperature and humidity.

On the calendar system of pranata mangsa in mid-October to early May (mangsa kalima to mangsa desta) is the rice planting season, mid-May to mid-September is the time of planting second crops (mangsa sadha to mangsa katiga) and the end of September to mid-October (mangsa kapat) is a period of break. According to Dewi (2005), the water needs of paddy including its percolations approaching to 200 mm, while for second crops to be deprived of water if rainfall is less than 100 mm per month. Therefore for the paddy field in ten daily of rainfall needed greater than 66.7 mm and for the second crops between 33.3 mm to 66.7 mm of rainfall.^[8] The evaluation of pranata mangsa planting time calendar are presented in tables 4, 5 and 6.

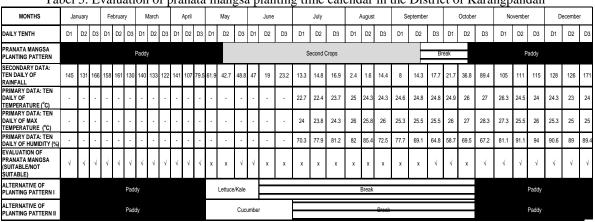
MONTHS	January			nuary Febru				March		April				May		June			July			August			September			October			Ν	er	I	ber		
DAILY TENTH	D1	D2	D3	D1	D2	D3	D1	D2	D3	D1	D2	D3	D1	D2	D3	D1	D2	D3	D1	D2	D3	D1	D2	D3	D1	D2	D3	D1	D2	D3	D1	D2	D3	D1	D2	D3
PRANATA MANGSA Planting Pattern	Paddy Second Crops													В	reak				Ра	Paddy																
SECONDARY DATA: TEN DAILY OF RAINFALL	101	115	112	105	5 98.8	87.4	74.4	65.2	70.5	75	69.9	29.2	41	34.4	38.3	23	14	11.3	8.5	17.9	11.1	5	2.9	4.3	2.5	5.5	11.3	18.4	21.1	39.5	59.2	63.4	68	57.9	80	114
PRIMARY DATA: TEN DAILY OF TEMPERATURE (°C)	-	-	-	-	-	-	-	-	-	-		-			-	-	-	-	26.4	25.2	25.3	26.2	25.7	25.8	23.6	23.4	21.9	24.5	25.3	24.8	27.8	27.3	27	25.8	26	25.5
PRIMARY DATA: TEN DAILY OF MAX TEMPERATURE (°C)	-	-	-	-	-	-	-	-	-	-	-	-	-	-	-	-	-	-	29	26	26	28.3	27	27	25.3	25.3	23.5	26	26	26	28.8	27.8	28	26.5	26	25.5
PRIMARY DATA: TEN DAILY OF HUMIDITY (%)	•				-			-	-	-				-	-	-	-	-	60.2	60.2	61.8	60.2	59.4	59.1	60.6	60.6	60.9	59.3	60.5	59.7	58.8	61.2	62	65.6	67	66.4
EVALUATION OF PRANATA MANGSA (SUITABLE/NOT SUITABLE)	V	V	V	V	V	V	V	x	٨	٨	V	x	x	V	4	x	x	x	x	x	x	x	x	x	x	x	1	V	V	x	x	x	V	x	V	V
ALTERNATIVE OF PLANTING PATTERN I				Pado	dy							M	aize				Break												_	Ka	Paddy					
ALTERNATIVE OF PLANTING PATTERN II	Paddy Cucumber/Eggplant										Ka	le/Spina	ich	Break												Ка										

Table 4. Evaluation of pranata mangsa planting time calendar in the District of Tulung

Recommendations

- 1) Alternative of Planting Pattern I
- a) Paddy was planted on late November to early March (1 time planting season).
- b) Maize can be planted in mid-March to early June, but must be noted for irrigation.
- c) Mid-June to mid-October is a period of break, because there is no water. Farmers can plant the short-lived vegetables horticultural crops such as kale or spinach in their yards.
- d) The short-lived vegetables horticultural crops such as kale or spinach can be planted in late October to mid-November.
- 2) Alternative of Planting Pattern II

- a) Paddy was planted on late November to early March (1 time planting season).
- b) Cucumber or eggplant can be planted in mid-March to early May and kale or spinach on mid-May to early June, otherwise it can also planting the other short-lived vegetables horticultural crops.
- c) Mid-June to mid-October is a period of break, because there is no water. Farmers can plant the short-lived vegetables horticultural crops such as kale or spinach in their yards.
- d) The short-lived vegetables horticultural crops such as kale or spinach can be planted in late October to mid-November.



Tabel 5. Evaluation of pranata mangsa planting time calendar in the District of Karangpandan

Recommendations:

- 1) Alternative of Planting Pattern I
- a) Paddy was planted on late October to late April (2 times planting season).
- b) Lettuce or kale can be planted on early May to early June, otherwise it can also planting the other short-lived vegetables horticultural crops.
- c) Mid-June to mid-OctoberPertengahan Juni Mid-June to mid-October is a period of break, because there is no water. Farmers can plant the short-lived vegetables horticultural crops such as lettuce, kale or spinach in their yards.
- 2) Alternative of Planting Pattern II
- a) Paddy was planted on late October to late April (2 times planting season).
- b) Cucumbers or the other short-lived vegetable horticultural crops can be planted on early May to late June, but must be noted for irrigation.
- c) Early July to mid-October is a period of break, because there is no water. Farmers can plant the short-lived vegetables horticultural crops such as kale or spinach in their yards.

MONTHS	J	lanuary	'	Fe	bruary	/		Marc	ch	April				Мау	lay		June		July				August		5	Septemb	er		Octobe	r	ovembe	r	D	er		
DAILY TENTH	D1	D2	D3	D1	D2	D3	D1	D2	D3	D1	D2	D3	D1	D2	D3	D1	D2	D3	D1	D2	D3	D1	D2	D3	D1	D2	D3	D1	D2	D3	D1	D2	D3	D1	D2	D3
PRANATA MANGSA Planting Pattern			Paddy													-				Second	l Crops	BI						ireak				I				
SECONDARY DATA: Ten daily of Rainfall	173	140	226	183	159	159.4	4 184	131	133	127	115	91.2	90.8	60.5	46.4	29	28	29.1	19.1	27.5	12.3	3.1	16.7	19.4	8	21.7	18.7	24.5	30.3	101	143	130	93	109	157	220
PRIMARY DATA: TEN DAILY OF TEMPERATURE (°C)	-	-	-	•		-	-	-		-	-	-		-		-	-	-	26.8	25.8	26.4	26.7	25.6	25.9	25.7	25.9	26.4	26.6	28	28.5	27.3	26.2	27	26.3	26	25.7
PRIMARY DATA: TEN DAILY OF MAX TEMPERATURE (°C)		-	-				-	-				-		-		-	-	-	28.8	28.3	28.3	29.8	28	27.3	28	27	27.5	27.5	28	31.3	29.5	27.5	28	27.3	28	28.3
PRIMARY DATA: TEN DAILY OF HUMIDITY (%)	-			•	-	-		-		-	-	-	-	-	-		-	-	59.7	60.9	60	58.1	55.7	58.5	57.3	56.9	56.5	57.2	55.3	53.4	58.2	65.7	65	58.1	56	58.5
EVALUATION OF PRANATA MANGSA (SUITABLE/NOT SUITABLE)	1	٨	V	V	1	V	V	4	V	٨	V	V	V	x	V	x	x	x	x	x	x	x	x	x	x	x	V	V	4	V	V	V	V	V	V	٨
ALTERNATIVE OF PLANTING PATTERN I	Paddy												Kale/	Spina	ch							Break									Paddy					
ALTERNATIVE OF PLANTING PATTERN II	Paddy												Maize								Break								Paddy							

Tabel 6. Evaluation of pranata mangsa planting time calendar in District of Mojogedang

1) Alternative of Planting Pattern I

Recommendations:

- a) Paddy was planted on late October to early May (2 times planting season).
- b) Kale or spinach can be planted on mid-May to late June, but must be noted for irrigation, otherwise it can also planting the other short-lived vegetables horticultural crops.
- c) Early July to mid-October is a period of break, because there is no water. Farmers can plant the short-lived vegetables horticultural crops such as kale or spinach in their yards.
- 2) Alternative of Planting Pattern II
- a) Paddy was planted on late October to late April (2 times of planting season).
- b) Maize can be planted on early May to late July, but must be noted for irrigation.
- c) Early August to mid-October is a period of break, because there is no water. Farmers can plant the short-lived vegetables horticultural crops such as kale or spinach in their yards.

Explanations:

: Paddy period

:ond crops period

: Break period due to the absence of water

: Horticultural plant period

Based on the results of the comparison on pranata mangsa cropping pattern system calendar with local precipitation conditions there are things that are not appropriate, namely the growing season with the water availability based on the average of rainfall in each research area. Therefore, evaluation of the pranata mangsa farming system calendar was nedded. This is in accordance with the opinion of Suntoro (2008) cit. Sarwanto et al. (2010) which states that the science of pranata mangsa is currently used by a minority of the Java community, especially farmers and poets associated with the livehoods shifting of some people to other sectors which are not related to agriculture and extreme seasonal changes make the pranata mangsa which is a guideline for farmers in Central Java since long ago seemed no longer valid so that necessary to be corrected. ^[13]

IV. Conclusion

Conclusion

ENSO has a small effect on rainfall, so that ENSO can not be used to evaluate the pranata mangsa.

The ENSO indicators can not be used to evaluate the pranata mangsa, so rainfall is used to evaluate the pranata mangsa. Evaluation of the pranata mangsa time of planting calendar are as follows:

- a. The District of Tulung
- 1) Alternative of Planting Pattern I: Paddy Maize Break Short-lived vegetable horticultural crops (Kale/Spinach)
- 2) Alternative of Planting Pattern II: Paddy Short-lived vegetable horticultural crops (Cucumbers/ Eggplant) Kale/Spinach Break Kale/ Spinach
- b. The District of Karangpandan
- Alternative of Planting Pattern I: Paddy Paddy Short-lived vegetable horticultural crops (Lettuce/Kale) Break
- Alternative of Planting Pattern II: Paddy Paddy Short-lived vegetable horticultural crops (Cucumbers) Break
- c. The District of Mojogedang
- 1) Alternative of Planting Pattern I: Paddy Paddy Short-lived vegetable horticultural crops (Kale/Spinach) Break
- 2) Alternative of Planting Pattern II: Paddy Paddy Maize Break.

V. Sugesstion

It is necessary to analysis of the factors that influence the rainfall beside the ENSO's, in addition to the results of the pranata mangsa evaluation in the form of several alternative cropping patterns can be tested and then used as guidelines to avoid losses due to climate change.

Acknowledgements

Thank you to the University of Sebelas Maret and the Ministry of Research, Technology and Education, Republic of Indonesia on cooperation and assistance so that this research can be done and hopefully can be useful for the society.

References

- [1]. Indonesian Ministry of Agriculture, Plan Performance of the Ministry of Agriculture. URL: deptan.go.id/sakip/admin/data/RKT_KEMENTAN_2014.pdf. Accessed on June 9th 2014.
- [2]. GHPALR [Great House of Parliament of Agricultural Land Resources], The Agricultural Sector Vulnerable to Climate Change. Great House of Parliament of Agricultural Land Resources. URL: http://litbang.keuangan.deptan.go.id. Accessed on April 7th 2014.
- [3]. Fidiyani R and Ubaidillah K, Translation of Natural Law According to Javanese People's Minds Based on Pranata Mangsa. Dynamics of Law Journal 12(3) 2012, 421-436.
- [4]. Miranda T, Deny H, Herry Y, Gutomo BA, Ali YA, Farmer Adaptation to Climate Change Impact of Agriculture Management. Research Report: The Field of Human Ecology Research Center of Population. Jakarta: Indonesian Institute of Sciences. (LIPI) 2011.
- [5]. Simanjuntak BH, Sri Yulianto JP, Kristoko DH, Modeling of New Pranata Mangsa based on Agro-meterology using LVQ (Learning Vector Quantization) and MAP Alov for Effective Planning of Cropping Pattern. Competitive Grant Final Report. Salatiga: Satya Wacana University 2010.
- [6]. Glantz MH, Currents of Change: Impacts of El Niño and La Niña on Climate and Society. London: Cambridge University Press 2001.
- [7]. Aldrian E, Gates LD, Widodo FH, Seasonal Variability of Indonesian Rainfall in ECHAM4 Simulations and In the Reanalyses: The Role of ENSO. Theoretical and Applied Climatology 87, 2007, 41–59.
- [8]. Dewi NK. Climate Suitability for Plant Growth. Journal of Agricultural Sciences 1(2), 2005, 1-15.
- [9]. Anisa KN and Sutikno, Analysis of Rainfall and El Nino Southern Oscillation Relationship in Rice Production Centers in Eastern Java with Copula Approach. Sepuluh November Institutes of Technology Surabaya (ITS) Journal of Science and Art 4(1), 2015, 49-54.
- [10]. Hilario F, Guzman RD, Ortega D, Hayman P, Alexander B, El Niño Southern Oscillation in the Philippines: Impacts, Forecasts, and Risk Management. Philippine Journal of Development 36(66), 2009.
- [11]. Galván L, Olías M, Izquierdo T, Cerón JC, Villarán RFD, Rainfall Estimation In SWAT: An Alternative Method to Simulate Orographic Precipitation. Journal of Hydrology 509, 2013, 257-265.
- [12]. Handoko, Basic Climatology: Second Edition. Department in Geophysics and Meteorology Faculty of Mathematic and Sciences, Bogor Institutes of Agriculture. Jakarta: Dunia Pustaka Jaya Inc 1995.
- [13]. Sarwanto, Rini B, Dyah F: The Identification of Indigenous Sciences on Pranata Mangsa System through the Study of Ethno Science. In Sajidan (eds). 7th National Seminar Proceedings of Biology Education, Faculty of Education Sebelas Maret University: Biology, Sciences, Environment and Learning. Surakarta, July 31st 2010. P229-236.