# Influence of the Soil types on the Terrestrial Gamma Radiation Dose Rate (TGRD) at Dange-Shuni and its Mining sites

Usman Abubakar<sup>1</sup>, Aminu Saidu<sup>2\*</sup>, Sabiu Bala Muhammad<sup>2</sup>, Junaidu Aliyu<sup>1,2</sup>, Abdullahi Musa Ibrahim<sup>2,3</sup>, Bashir Abdullahi<sup>2,4</sup>, Musa Adamu Wasagu<sup>2,5</sup>

1.Department of Physics, Faculty of Science, Sokoto State University.

2. Department of Physics, Faculty of Science, Usmanu Danfodiyo University, Sokoto.

3. Nigerian Nuclear Regulatory Authority, North-East Zonal Office Gombe.

4. Government Secondary School Waka-Biu, Borno.

5. College of Basic and Advanced Studies Yelwa Yauri, Kebbi

\* Corresponding Author: saidu.aminu@udusok.edu.ng

## Abstract

Terrestrial gamma radiation dose is among the major contributors to the mean dose rate received by the population of the world. This work aimed at assessing the level of terrestrial gamma radiation due to long live occurring radionuclides ( $^{232}$ Th,  $^{238}$ U and  $^{40}$ K) from two identified soil types (Arenosol and Acrisol soil) at different locations of the study area using  $\gamma$ -ray spectrometry. Measurements of Terrestrial gamma radiation dose rates (TGRD) of Dange-Shuni Local Government Area (L.G.A) were carried out using a Geiger Muller (GM) Detector handheld radiation survey meter (RADOS RDS-31). The range of the TGDR from the Arenosol soil falls between 40 - 190 nGyh<sup>-1</sup> with arithmetic mean of 93.5 nGyh<sup>-1</sup>. While the range of measured TGRD from the Acrisol soil type is 100 - 170 nGyh<sup>-1</sup>, with arithmetic mean of 130 nGyh<sup>-1</sup>. The overall result from the study area shows that the measured TGRD rates at the majority of the locations is higher than the worldwide reference value of 59 nGyh<sup>-1</sup> However the result from locations covered by Acrisol soil shows higher radiation dose than the ones covered by Arenosol soil. The calculated annual effective doses for the locations covered by Arenosol soil range from 0.18 – 0.31 mSv.y<sup>-1</sup> with an average value of 0.24 mSv.y<sup>-1</sup>. The worldwide average annual effective dose is approximately 0.5 mSv.y<sup>-1</sup>. The distribution of these measurements in various settlements of the LGA shows the influence of soil types on the dose rate values. The data obtained could be used in formulating safety standard and radiological guidelines.

Keywords: gamma, dose rates, effective dose, Arenosol, Acrisol, Mines

Date of Submission: 12-03-2022

Date of Acceptance: 28-03-2022

#### I. Introduction

Measurement of radiation dose and its distribution is very vital in assessing the health risk to a population [1]. The exposure of human beings to radiation from natural and artificial sources of radiation in the environment is continuous and unavoidable. Environmental. Cosmic and terrestrial radiation are the major source of ionizing radiation to the public. Much of concern are primordial radionuclides ( $^{238}$ U,  $^{232}$ Th and their decay products as well as  $^{40}$ K), which serve as the major contributors of terrestrial background radiation [2 - 6]. Uranium ( $^{238}$ U) and thorium ( $^{232}$ Th) are in sufficient quantity to contribute significant radiation dose, being them radionuclides with very long half-lives compared to age the of the earth. Gamma radiation from these radionuclides represents the main external source of irradiation to the human body [7 - 9].

Soil is formed as a result of weathering processes of lithosphere and rocks. In that way rocks and minerals are converted to major constituents of soil; consequently, the primordial radioactive elements are taken from their parent rocks and deposited in to soil. The nature of the parent rocks and their abundance as well as physical and geochemical processes (i.e. weathering, transportation and deposition), determine the concentration of primordial radionuclides in soil largely [10, 11]. Igneous rocks, such as granites, are known to contain much radionuclides than sedimentary rocks. Also, sedimentary processes sorting weathered materials lead to variations of radionuclide concentrations in different types of sedimentary rocks [12].

Furthermore, human activity, such as mining and milling [13], coal burning [14, 15], oil and natural gas production [16, 17], agricultural fertilizer application [18] and power generation [19, 20] lead to elevated

concentrations of natural radionuclides in soils. Soil therefore served as one of the major sources of external exposure to natural ionizing radiation in humans [21 - 23]. Evaluation of external radiation (gamma) dose and its radiological side effect have been done by various researchers [24 - 30].

Different types of soil exist in the landscape that cover the geographical area of Sokoto State. However only two quaternary types of soil exist in Dange-Shuni L.G.A (Study area) Fig 1. The two types of soil are: Arenosol and Acrisol soil. Arenosol, one of the 30 soil groups in the classification system of the Food and Agriculture Organization (FAO). Arenosols are sandy-textured soils that lack any significant soil profile development. They exhibit only a partially formed surface horizon (uppermost layer) that is low in humus. They occupy about 7 percent of the continental surface area of the Earth, and they are found in arid regions such as the Sahel of western Africa and the deserts of western Australia. Acrisol is a Reference Soil Group of the World Reference Base for Soil Resources (WRB). It has a clay-rich subsoil and is associated with humid. Acrisols form on old landscapes that have an undulating topography and a humid tropical climate. They occupy just under 8 percent of the continental land surface on Earth, covering areas throughout central and northern Latin America, Southeast Asia, and West Africa. The age, mineralogy, and extensive leaching of these soils have led to low levels of plant nutrients, excess aluminum, and high erodibility, all of which make agriculture problematic [31].

This work therefore aimed at assessing the terrestrial gamma radiation dose due to radionuclides in different type of soil that covers the area of Dange-Shuni Local Government Area Sokoto State Nigeria.

#### 2.1 Study Area

#### **II.** Materials And Methods

Dange-shuni is a local government area in Sokoto State. It geographically lies between longitude  $5^{0}10'00''$  E and  $5^{0}40'02''$ E and latitude  $12^{0}39'00''$  N and  $13^{0}0'00''$ N. Dange-shuni share boundaries with Sokoto south and kware local government in the north. Shagari and Bodinga in the west and Rabah Local government in the east [32]. The climate of Sokoto state, is characterized by annual rain fall ranges from 30-40 inches, May/June to September/October with the heaviest rainfall in August and some part of September, in the long dry season (6 - 8 months) the air is very dry with relative humidity constantly between 40% and the temperature as high as  $40^{0}$ . As per the latest census 2006, the population of Dange-Shuni L.G.A is 0. 19 million, with an estimated projection reaching 0.26 million by 2016, which is contributing 44% to the total population of the Sokoto. State The density of the L.G.A population is 232 persons per km<sup>2</sup> with 1,126 km<sup>2</sup> area [34].

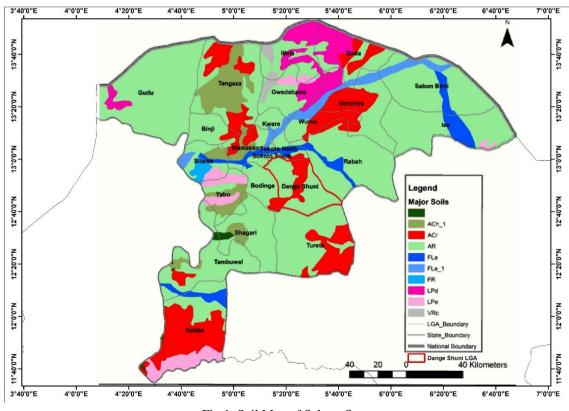


Fig 1: Soil Map of Sokoto State

## 2.2 SURVEY METRE (RADOS RDS-31)

Measurements were carried out using a GM Detector handheld radiation survey metre (RADOS RDS-31), developed by Mirion Technologies. The device is designed for a wide range of applications including the in situ dose rate measurements in field conditions, in nuclear industry and for protection against radiological hazards by personnel in working environment. The meter readings were in micro sievert per hour, and the mean TGRD readings were converted to  $nGyh^{-1}$  using the recommended conversion factor of 1  $\mu$ Sv  $h^{-1}$  to 1000  $nGyh^{-1}$ . The meter has a linear response to ionizing radiation between 48 keV and 3 MeV which cover majority of the emitted gamma radiation from terrestrial sources [33]. The facility was obtainable at the Nigerian Nuclear Regulatory Authority North-East Zonal office Gombe State.

## 2.3 Measurements of Terrestrial Gamma Radiation Dose Rates

The terrestrial gamma radiation dose (TGRD) rates within the study area were measured at various locations (Fig 2) based on soil types. Measurements were carried out using a handheld radiation survey metre (RADOS RDS-31), developed by Mirion Technologies (Canberra), In USA.

A measurement campaign was conducted for duration of 2 weeks, starting from 29 January 2022 to 14 February 2022. The data was taken approximately 1 m above the ground at each of the locations. Measurements were recorded when the reading on the survey meter was stable. The set of three readings were taken from each point with 5- min interval, and an average of these values was recorded in order to minimize the error. Global positioning system (GPS) Garmin (GPS Map76). was used to record the geographical coordinates of each measurement point.

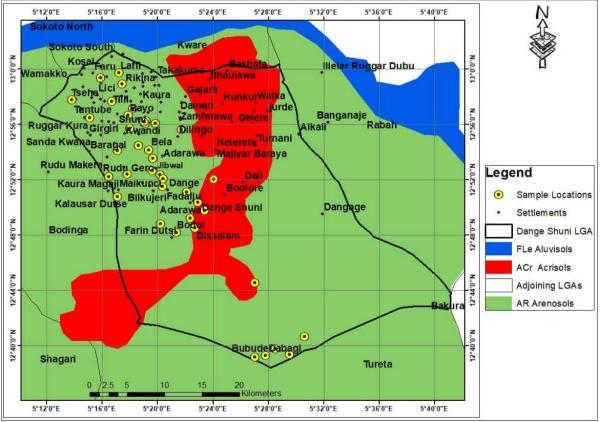


Figure 2: Map Showing Sampling Locations in Dange-Shuni L.G.A

## 2.4 Annual Effective Dose (AED)

Calculating the expected annual effective dose received by the population attributable to radioactivity in soil is very important. Two factors are important in the course of estimating the effective dose in any environment: the conversion coefficient from Gy  $h^{-1}$  to Sv  $h^{-1}$ ; and the occupancy factor. Occupancy factor vary base on the prevailing environmental condition in a certain location and it has been estimated for the rural and urban dwellers in Nigeria as 0.3 and 0.22 respectively [34]. The AED will be calculated using Equation 1. A<sub>out</sub> (mSvy<sup>-1</sup>) = D (nGyh<sup>-1</sup>) x 8760h x 0.3 x 0.7 (SvGy<sup>-1</sup>) x 10<sup>-6</sup> (1) Where  $A_{out}$  is the annual effective dose for the outdoor environments respectively and D is the absorbed dose rate. 0.7 Sv Gy<sup>-1</sup> is the conversion coefficient and 0.3 is the occupancy factor for the rural dwellers in Nigeria.

S/N	Location	Soil Type	Latitude (N)	Longitude (E)	Dose Rate (nGyh <sup>-1</sup>
1	Amanawa	Arenosols Ar (Sandy Soil)	$12.90816^{0}$	$005.30987^{0}$	50
2	Asarara	Arenosols Ar (Sandy Soil)	$12.66306^{0}$	$005.47459^{\circ}$	50
3	Asarara majema	Arenosols Ar (Sandy Soil)	$12.65522^{0}$	$005.46274^{\circ}$	40
1	Bayo	Arenosols Ar (Sandy Soil)	$12.94455^{\circ}$	$005.29777^{0}$	90
5	Majia bela	Arenosols Ar (Sandy Soil)	$12.90241^{\circ}$	$005.32258^{0}$	90
5	Budude	Arenosols Ar (Sandy Soil)	$12.64671^{0}$	$005.45360^{\circ}$	90
7	Dabagi – lafiya	Arenosols Ar (Sandy Soil)	$12.74270^{0}$	$005.44973^{0}$	50
3	Dange	Arenosols Ar (Sandy Soil)	$12.85882^{0}$	$005.33917^{0}$	110
)	Galankawa	Arenosols Ar (Sandy Soil)	$12.86809^{0}$	$005.33965^{\circ}$	170
0	*Galankawa – south	Arenosols Ar (Sandy Soil)	$12.86809^{0}$	$005.33965^{\circ}$	170
1	*Galankawa – west	Arenosols Ar (Sandy Soil)	$12.87272^{0}$	$005.33558^{0}$	80
2	Kalausar dutsi	Arenosols Ar (Sandy Soil)	$12.84641^{\circ}$	$005.28474^{\circ}$	50
3	Kwanan kwandi	Arenosols Ar (Sandy Soil)	$12.43552^{0}$	$005.30301^{\circ}$	90
4	Kwanan lofa	Arenosols Ar (Sandy Soil)	$12.67822^{0}$	$005.50991^{\circ}$	80
15	Kwandi	Arenosols Ar (Sandy Soil)	$12.92846^{0}$	$005.29949^{0}$	160
6	Kwannawa	Arenosols Ar (Sandy Soil)	$12.98957^{0}$	$005.26442^{0}$	90
7	Liffi	Arenosols Ar (Sandy Soil)	$12.99548^{0}$	$005.28663^{\circ}$	60
18	*Lungu	Arenosols Ar (Sandy Soil)	$12.93538^{0}$	$005.31701^{\circ}$	100
19	Makera – east	Arenosols Ar (Sandy Soil)	$12.93459^{0}$	$005.33003^{0}$	70
20	<sup>*</sup> Lungu – south	Arenosols Ar (Sandy Soil)	$12.93473^{0}$	$005.31825^{0}$	190
21	*Lungu – west	Arenosols Ar (Sandy Soil)	$12.93650^{\circ}$	$005.31671^{\circ}$	90
22	Mallandi	Arenosols Ar (Sandy Soil)	$12.65648^{0}$	$005.49174^{\circ}$	40
23	Rikina	Arenosols Ar (Sandy Soil)	$12.98211^{\circ}$	$005.29038^{\circ}$	80
24	Rudun gero	Arenosols Ar (Sandy Soil)	$12.87358^{0}$	$005.29636^{0}$	100
25	Rudun makera	Arenosols Ar (Sandy Soil)	$12.86740^{\circ}$	$005.27013^{\circ}$	120
26	Sabon garin banganange	Arenosols Ar (Sandy Soil)	$12.92710^{0}$	$005.36160^{\circ}$	100
27	Tilli	Arenosols Ar (Sandy Soil)	$12.96124^{0}$	$005.27807^{0}$	70
28	Tsefe	Arenosols Ar (Sandy Soil)	$12.96322^{0}$	$005.22967^{0}$	90
.9	Tuntube	Arenosols Ar (Sandy Soil)	$12.94147^{0}$	$005.25156^{\circ}$	70
80	Lugga	Arenosols Ar (Sandy Soil)	$12.90175^{\circ}$	$005.28488^{0}$	120
31	Gidan gara	Arenosols Ar (Sandy Soil)	$12.87810^{\circ}$	$005.32687^{0}$	100
32	Marina	Arenosols Ar (Sandy Soil)	$12.95286^{\circ}$	$005.30317^{0}$	120
33	Bodai kaura	Arenosols Ar (Sandy Soil)	$12.81355^{\circ}$	$005.33674^{\circ}$	140
34	<sup>*</sup> Lungu mining site	Arenosols Ar (Sandy Soil)	$12.93754^{\circ}$	005.31933 <sup>0</sup>	60

III.ResultsTable 1: Gamma Dose Rate in air from Arenosols soil

Mean	93.5
Min	40
Max	190

## Note: (\*) Means locations at mine and its environs

#### Table 2: Gamma Dose Rate in air from Acrisols soil

S/N	Location	Soil Type	Latitude (N)	Longitude (E)	Dose Rate (nGyh <sup>-1</sup> )
1	Bissalam	Acrisols ACr (Clay Soil)	$12.80884^{\circ}$	$005.37773^{0}$	150
2	Bodai magaji sajo	Acrisols ACr (Clay Soil)	$12.80336^{\circ}$	$005.35563^{0}$	170
3	Dandutsi	Acrisols ACr (Clay Soil)	$12.82973^{\circ}$	$005.38961^{\circ}$	170
4	Fajaldu	Acrisols ACr (Clay Soil)	$12.83970^{\circ}$	$005.38138^{0}$	110
5	Illela bissalam	Acrisols ACr (Clay Soil)	$12.82050^{\circ}$	$005.37231^{\circ}$	120
6	*Majia	Acrisols ACr (Clay Soil)	$12.89273^{\circ}$	$005.32710^{0}$	100
7	*Majia – east	Acrisols ACr (Clay Soil)	$12.89273^{\circ}$	$005.32710^{0}$	100
8	Wababe	Acrisols ACr (Clay Soil)	$12.86724^{\circ}$	$005.40078^{0}$	120
			130 100		
		Max	170		

Note: (<sup>\*</sup>) Means locations at mine and its environs

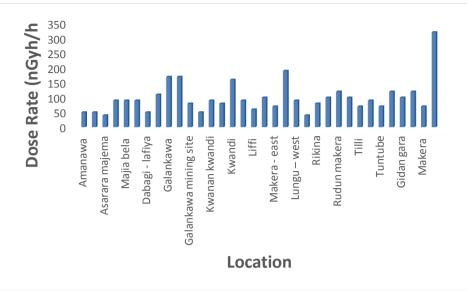


Fig 3 : Gamma Dose Rate in Air from Arensols soil

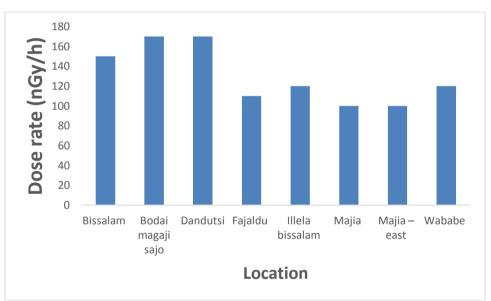


Fig 4 : Gamma Dose Rate in Air from Acrisols soil

					Annual Effective Dose
S/N	Location	Soil Type	Latitude (N)	Longitude (E)	(mSvy <sup>-1</sup> )
1	Amanawa	Arenosols	$12.90816^{\circ}$	$005.30987^{0}$	0.09198
2	Asarara	Arenosols	$12.66306^{\circ}$	$005.47459^{0}$	0.09198
3	Asarara majema	Arenosols	$12.65522^{0}$	$005.46274^{0}$	0.073584
4	Bayo	Arenosols	$12.94455^{\circ}$	$005.29777^{0}$	0.165564
5	Majia bela	Arenosols	$12.90241^{\circ}$	$005.32258^{0}$	0.165564
6	Budude	Arenosols	$12.64671^{0}$	$005.45360^{0}$	0.165564
7	Dabagi – lafiya	Arenosols	$12.74270^{0}$	$005.44973^{0}$	0.09198
8	Dange	Arenosols	$12.85882^{0}$	$005.33917^{0}$	0.202356
9	Galankawa	Arenosols	$12.86809^{0}$	$005.33965^{0}$	0.312732
10	Galankawa – south	Arenosols	$12.86809^{0}$	$005.33965^{\circ}$	0.312732
11	Galankawa mining site	Arenosols	$12.87272^{0}$	$005.33558^{0}$	0.147168
12	Kalausar dutsi	Arenosols	$12.84641^{\circ}$	$005.28474^{0}$	0.09198
13	Kwanan kwandi	Arenosols	$12.43552^{0}$	$005.30301^{0}$	0.165564
14	Kwanan lofa	Arenosols	$12.67822^{0}$	$005.50991^{0}$	0.147168
15	Kwandi	Arenosols	$12.92846^{\circ}$	$005.29949^{0}$	0.294336
16	Kwannawa	Arenosols	$12.98957^{0}$	$005.26442^{0}$	0.165564
17	Liffi	Arenosols	$12.99548^{0}$	$005.28663^{0}$	0.110376
18	Lungu	Arenosols	$12.93538^{0}$	$005.31701^{0}$	0.18396

DOI: 10.9790/4861-1402012633

www.iosrjournals.org

Influence of the Soil types on the Terrestrial Gamma Radiation Dose Rate (TGRD) at ..

	Min Max				).073584 ).349524
		Mean			0.168269
4	Lungu mining site	Arenosols	$12.93754^{0}$	$005.31933^{0}$	0.110376
3	Bodai kaura	Arenosols	$12.81355^{\circ}$	$005.33674^{0}$	0.128772
2	Marina	Arenosols	$12.95286^{\circ}$	$005.30317^{0}$	0.220752
1	Gidan gara	Arenosols	$12.87810^{0}$	$005.32687^{0}$	0.18396
30	Lugga	Arenosols	$12.90175^{\circ}$	$005.28488^{0}$	0.220752
29	Tuntube	Arenosols	$12.94147^{0}$	$005.25156^{0}$	0.128772
28	Tsefe	Arenosols	$12.96322^{\circ}$	$005.22967^{0}$	0.165564
27	Tilli	Arenosols	$12.96124^{\circ}$	$005.27807^{0}$	0.128772
26	Sabon garin banganange	Arenosols	$12.92710^{0}$	$005.36160^{\circ}$	0.18396
25	Rudun makera	Arenosols	$12.86740^{0}$	$005.27013^{0}$	0.220752
24	Rudun gero	Arenosols	$12.87358^{0}$	$005.29636^{0}$	0.18396
23	Rikina	Arenosols	$12.98211^{\circ}$	$005.29038^{0}$	0.147168
22	Mallandi	Arenosols	$12.65648^{\circ}$	$005.49174^{0}$	0.073584
21	Lungu – west	Arenosols	$12.93650^{\circ}$	$005.31671^{0}$	0.165564
20	Lungu – south	Arenosols	$12.93473^{0}$	$005.31825^{0}$	0.349524
19	Makera – east	Arenosols	$12.93459^{0}$	$005.33003^{0}$	0.128772

Table 4: Population Weighted Annual Effective Dose (due to Acrisols soil type)

S/N	Location	Soil Type	Latitude (N)	Longitude (E)	Annual Effective Dose (mSvy <sup>-1</sup> )
1	Bissalam	Acrisols ACr (Clay Soil)	$12.80884^{0}$	$005.37773^{0}$	0.27594
2	Bodai magaji sajo	Acrisols ACr (Clay Soil)	$12.80336^{0}$	$005.35563^{0}$	0.312732
3	Dandutsi	Acrisols ACr (Clay Soil)	$12.82973^{0}$	$005.38961^{\circ}$	0.312732
4	Fajaldu	Acrisols ACr (Clay Soil)	$12.83970^{0}$	$005.38138^{0}$	0.202356
5	Illela bissalam	Acrisols ACr (Clay Soil)	$12.82050^{0}$	$005.37231^{\circ}$	0.220752
6	Majia	Acrisols ACr (Clay Soil)	$12.89273^{0}$	$005.32710^{\circ}$	0.18396
7	Majia – east	Acrisols ACr (Clay Soil)	$12.89273^{0}$	$005.32710^{\circ}$	0.18396
8	Wababe	Acrisols ACr (Clay Soil)	$12.86724^{0}$	$005.40078^{0}$	0.220752
				Mean	0.239148
				Min	0.18396
				Max	0.312732

## IV. Discussion

An important quantity to consider in the analysis of radiation risk to humans and the rest of biota is the absorbed dose rate. The absorbed dose rate, D (nGy  $h^{-1}$ ), at a height of 1 m above the ground surface due to the concentrations of radioactive materials most likely <sup>238</sup>U, <sup>232</sup>Th and <sup>40</sup>K in the soil was measured at different locations of different settlements of the study area. The recorded measurements were presented in Table 1 and 2 and depicted in Fig. 3 and 4 according to the existing soil type in the study area.

The different soil type that exists are the Arenosol and Acrisol soil type. The Arenosols are sandytextured soils that exhibit only a partially formed surface horizon (uppermost layer) that is low in humus. Arenosols are found in arid regions such as the Sahel of western Africa and the deserts of western Australia. While the Acrisols form on old landscapes that have an undulating topography and a humid tropical climate. It has a clay-rich subsoil and is associated with humid. Acrisol soil type covers areas throughout central and northern Latin America, Southeast Asia, and West Africa.

The TGRD rate from forty-two (42) settlements of the study area was assessed. Arenosol soil type covers the land of thirty-four (34) locations. While the remaining eight locations were covered by Acrisol soil type. The range of the TGRD from the Arenosol soil falls between 40 - 190 nGyh<sup>-1</sup> with minimum of 40 nGyh<sup>-1</sup> at Asarara Majeama and Mallandi, maximum of 190 nGyh<sup>1</sup> at Lungu South and average of 93.5 nGyh<sup>1</sup>. On the other hand, the range of measured TGRD from the Acrisol soil type is 100 - 170 nGyh<sup>1</sup>, with minimum of 100 nGyh<sup>1</sup> at Majia and Majia East, maximum of 170 nGyh<sup>1</sup> at Bodai Magaji Sajo and Dandutsi. and mean of 130 nGyh<sup>1</sup>. The overall result from the study area shows that the measured TGRD rates at the majority of the locations is higher than the worldwide reference value of 59 nGyh<sup>-1</sup> (UNSCEAR 2000). However, the result from locations covered by Acrisol soil shows higher radiation dose than the ones covered by Arenosol soil. TGRD is mainly due to presence of long live radionuclides (<sup>238</sup>U, <sup>234</sup>Th and <sup>40</sup>K) in the soil.

Two factors are important in the course of estimating the effective dose in any environment: the conversion coefficient from Gy  $h^{-1}$  to Sv  $h^{-1}$ ; and the occupancy factor. The absorbed dose to effective dose conversion coefficient gives the equivalent human dose in Sv  $y^{-1}$  from the absorbed dose rate in air (Gy  $h^{-1}$ ) while the occupancy factor gives the part of the time a person is expected to be exposed to outdoor radiation. Occupancy factor vary base on the prevailing environmental condition in a certain location and it has been estimated for the rural and urban dwellers in Nigeria as 0.3 and 0.22 respectively [34]. The settlements assessed

in this work are mainly rural areas. The rural outdoor occupancy factor is therefore 50% above the world average [2]. The conversion coefficient and the occupancy factor given as  $0.7 \text{ Sv Gy}^{-1}$  and 0.3 respectively were therefore used for the calculation of the annual effective dose and the result is shown Table 3 and 4.

The calculated annual effective doses for the locations covered by Arenosol soil range from 0.07 - 0.35  $mSvy^{-1}$  with an average value of  $0.17 mSv y^{-1}$ . While for the locations covered by Acrisol soil range from  $0.18 - 0.31 mSv.y^{-1}$  with an average value of  $0.24 mSv.y^{-1}$ . The worldwide average annual effective dose is approximately 0.5 mSv.y<sup>-1</sup> (11) and the results for individual countries being generally within the 0.3 - 0.6 mSv range. Therefore, the population weighted average annual effective dose from the Arenosol soil is about three times less than the average worldwide control limits, but only about two times less for the AED from Acrisol soil type of the study area.

Two mining sites were traced in the study area: the Galankawa; and Lungu mines. The TGRD rates at and around these mines were also assessed. The radiation dose rates in and around the mines were found not different from other locations where there is no mining activities. This may be because those mines were abandoned for long and possibly the effect of mining in bringing out radioactive materials to the surface of the earth has been vanished.

## V. Conclusion

The measured TGRD rates at the majority of the locations is higher than the worldwide reference value of 59 nGyh<sup>-1</sup>. However, the result from locations covered by Acrisol soil shows higher radiation dose than the ones covered by Arenosol soil.

The population weighted average annual effective dose from the Arenosol soil is about three times less than the average worldwide control limits, but only about two times less for the AED from Acrisol soil type of the study area.

The radiation dose rates in and around the mines were found not different from other locations where there is no mining activities.

#### Acknowledgement

The authors are thankful to the residents of the study area for their cooperation during the fieldwork, lab staff of Usmanu Danfodiyo University Sokoto, institutional base grant by TETFUND via Sokoto State University, and the Nigeria Nuclear Regulatory Authority for their support in providing the necessary facilities.

#### References

- Senthilkumar B, Dhavamani V, Ramkumar S, and Philominathan P, (2010), 'Measurement of gamma radiation levels in soil samples from Thanjavur using γ-ray spectrometry and estimation of population exposure' Journal of Medical Physics 35(1):48-5
- [2]. UNSCEAR (2008) Source and effects of ionizing radiation, United Nations. Scientific Committee on the Effects of Atomic Radiation, United Nations, New York
- [3]. Ako"zcan S (2013) Natural and artificial radioactivity levels and hazards of soils in the Ku"cu"k Menderes Basin, Turkey. Environ Earth Sci 71(10):4611–4614
- [4]. Erees, FS, Ako zcan S, Parlak Y, Cam S (2006) Assessment of dose rates around Manisa (Turkey). Radiat Meas 41:598–601
- [5]. Jankovic' M, Todorovic' D, Savanovic' M (2008) Radioactivity measurements in soil samples collected in the Republic of Srpska. Radiat Meas 43:1448–1452
- [6]. IAEA, 2003. Extent of environmental contamination by naturally occurring radioactive material (NORM) and technological options for mitigation. Technical Report Ser. No. 419.
- [7]. Tufail M, Asghar M, Akram M, Javied S, Khan K, Mujahid SA (2013) Measurement of natural radioactivity in soil from Peshawar basin of Pakistan. J Radioanal Nucl Chem 298:1085–1096
- [8]. Hasan M. Khan, Muhammad Ismail, Muhammad Abid Zia & Khalid Khan (2012): Measurement of radionuclides and absorbed dose rates in soil samples of Peshawar, Pakistan, using gamma ray spectrometry, Isotopes in Environmental and Health Studies, DOI:10.1080/10256016.2012.641963
- [9]. Ojovan MI, Lee WE (2005) Naturally occurring radionuclides. In: Ojovan MI, Lee WE (eds) An introduction to nuclear waste immobilization. Elsevier Ltd., Pennsylvania, pp 43–52
- [10]. Agbalagba EO, Avwirib GO, Chad-Umorehb YE (2012) c-Spectroscopy measurement of natural radioactivity and assessment of radiation hazard indices in soil samples from oil fields environment of Delta State, Nigeria. J Environ Radioact 109:64–70
- [11]. Alaamer, A.S., 2008. Assessment of human exposures to natural sources of radiation in soil of Riyadh, Saudi Arabia. Turkish J. Eng. Env. Sci. 32, 229e234
- [12]. EPA (1992) Guidance for data useability in risk assessment (Part B). United States Environmental Protection Agency, Washington
- [13]. Sar dou Bochud FO, Baechler S, Mor se KN, Merlin N, Froidevaux P (2011) Natural radioactivity measurements and dose calculations to the public: Case of the uranium-bearing region of Poli in Cameroon. Radiat Meas 46(2):254–260
- [14]. Carvalho, F.P., Madruga, M.J., Reis, M.C., Alves, J.G., Oliveira, J.M., Gouveia, J.S., 2007. Radioactivity in the environment around past radium and uranium mining sites of Portugal. J. Environ. Radioact 96, 39e46.
- [15]. Lu X, Liu W, Zhao C, Chen C (2013) Environmental assessment of heavy metal and natural radioactivity in soil around a coal-fired power plants in China. J Radioanal Nucl Chem 295:1845–1854
- [16]. Hilal MA, Attallah MF, Mohamed GY, Fayez-Hassan M (2014) Evaluation of radiation hazard potential of TENORM waste from oil and natural gas production. J Environ Radioact 136:121–126
- [17]. Landsberger, S., Brabec, C., Canion, B., Hashem, J., Lu, C., Millsap, D., George, G., 2013. Determination of <sup>226</sup>Ra, <sup>228</sup>Ra and <sup>210</sup>Pb in NORM products from oil and gas exploration: Problems in activity underestimation due to the presence of metals and self-absorption of photons. J. Environ. Radioact. 125, 23-26.

- [18]. Santawamaitre T, Malain D, Al-Sulaiti HA, Matthews M, Bradley DA, Regan PH (2011) Study of natural radioactivity riverbank soils along the Chao Phraya river basin in Thailand. Nucl Instrum Methods Phys Res Sect A 652(1):920–924
- [19]. Tsai TL, Lin CC, Wang TW, Chu TC (2008) Radioactivity concentrations and dose assessment for soil samples around nuclear power plant IV in Taiwan. J Radiol Prot 28:347–360
- [20]. C, evik U, Damla N and Nezir S 2007 Radiological characterization of Cayirhan coal-fired power plant in Turkey Fuel 86 2509–13
   [21]. Montes ML, Mercader RC, Taylor MA, Runco J, Desimoni J (2012) Assessment of natural radioactivity levels and their
- relationship with soil characteristics in undisturbed soils of the northeast of Buenos Aires province. J Environ Radioact 105:30–39 [22]. Barré, P., Velde, B., Fontaine, C., Catel, N., Abbadie, L., 2008. Which 2:1 clay minerals are involved in the soil potassium
- reservoir? Insights from potassium addition or removal experiments on three temperate grassland soil clay assemblages. Geoderma 146, 216e223.
- [23]. Kova'cs T, Szeiler G, Fa'bia'n F, Kardos R, Gregoric' A, Vaupotic' J (2013) Systematic survey of natural radioactivity of soil in Slovenia. J Environ Radioact 122:70–78
- [24]. Al-Kharouf SJ, Al-Hamarneh IF, Dababneh M (2008) Natural radioactivity, dose assessment and uranium uptake by agricultural crops at Khan Al-Zabeeb, Jordan. J Environ Radioact 99:1192–1199
- [25]. Huy, N.Q., Luyen, T.V., 2006. Study on external exposure doses from terrestrial radioactivity in southern Vietnam. Radiat. Prot. Dosim. 118 (3), 331e336
- [26]. Alatise OO, Babalola IA, Olowofela JA (2008) Distribution of some natural gamma-emitting radionuclides in the soils of the coastal areas of Nigeria. J Environ Radioact 99:1746–1749
- [27]. Lee SK, Wagiran H, Ramli AT, Apriantoro NH, Wood AK (2009) Radiological monitoring: terrestrial natural radionuclides in Kinta District, Perak, Malaysia. J Environ Radioact 100:368–374
- [28]. Nenadovic´S, Nenadovic´M, Kljajevic´L, Vukanac I, Poznanovic´M, Mihajlovic´-Radosavljevic´A, Pavlovic´V (2012) Vertical distribution of natural radionuclides in soil: assessment of external exposure of population in cultivated and undisturbed areas. Sci Total Environ 429:309–316
- [29]. Saleh MA, Ramli AT, Alajerami Y, Aliyu AS (2013) Assessment of environmental 226Ra, 232Th and 40K concentrations in the region of elevated radiation background in Segamat District, Johor, Malaysia. J Environ Radioact 124:130–140
- [30]. UNSCEAR (2000) Source and effects of ionizing radiation. United Nations Scientific Committee on the Effects of Atomic Radiation, United Nations, New York
- $[31]. https://www.isric.org/sites/default/files/major_soils_of_the_world/set6/ac/acrisol.pdf$
- [32]. Abubakar M, Ipinjolu J, Magawata I, Manga B. Some Physical Parameters of the Sokoto-Rima River System in North-Western Nigeria. Scientific Journal of Environmental Sciences. 2013; 2(5):93-100.
- [33]. Garba N. N, Ramli A. T, Saleh M. A, Sanusi M. S and Gabdo H. T (2014), 'Assessment of terrestrial gamma radiation dose rate of Kelantan State, Malaysia: Relationship between the geological formation and soil type to radiation dose rate' J Radioanal Nucl Chem 302:201–209
- [34]. 34.Census 2006, national population commission, national bureau of statistics. https://www.citypopulation.de/php/nigeriaadmin.php

Usman Abubakar, et. al. "Influence of the Soil types on the Terrestrial Gamma Radiation Dose Rate (TGRD) at Dange-Shuni and its Mining sites." *IOSR Journal of Applied Physics (IOSR-JAP)*, 14(02), 2022, pp. 26-33.