Pothole Detection And Segmentation With Suggestive Remedies Using Yolo

Dhanush Kumar, Monish Kumar, Lvs Karthik,

Dept. Of Networking And Communications, College Of Srm Institute Of Science And Technology, Ktr, Chennai

Dr.V.Elizabeth Jesi,

Associate Professor, Dept. Of Networking And Communications, Srm Institute Of Science And Technology, Ktr, Chennai

Abstract

the pothole detection and segmentation with suggestive remedies using yolo represents a groundbreaking innovation in transportation infrastructure renovation. This era integrates advanced sensors, ai-pushed algorithms, and actual-time records evaluation to locate and pinpoint potholes swiftly and correctly on roads. By harnessing gadget gaining knowledge of and deep learning, this system allows proactive identification of avenue defects, drastically improving street protection, lowering automobile damage, and stopping accidents. Moreover, it enables efficient repair management by means of streamlining communique between authorities and repair crews, optimizing useful resource allocation, and minimizing site visitors disruptions. This pioneering device no longer most effective revolutionizes avenue upkeep but also contributes to price savings, prolonged street lifespan, and improved average transportation efficiency, marking a substantial leap in the direction of smarter, more secure, and extra sustainable cities. This could be a turning point inside the civil and pwd departments and will make sure higher nice and harm free roads with true pleasant of materials.

Keywords: image processing, deep learning, transportation, sustainable solution, resnet-50, u-net, data augmentation, segmenting.

Date of submission: 16-03-2024

date of acceptance: 26-03-2024

I. Introduction

A strong and efficient pothole detection and segmentation with suggestive remedies using yolo stands as an vital innovation in modern-day infrastructure control. This complete machine amalgamates modern technology with sensible application to deal with a ubiquitous city undertaking: avenue potholes. At its middle lies the integration of the yolov8 (you only look once version 8) model, a pivotal issue improving the device's efficacy through its first rate segmentation abilities. Roadway potholes represent a giant chance, impacting vehicular protection, inflicting visitors disruptions, and leading to high priced vehicular damages and potential accidents. Addressing those problems right away is critical for public safety and powerful infrastructure management. The pothole detection and segmentation with suggestive remedies using yolo revolutionizes this process with the aid of employing yolov8, a sophisticated deep learning version renowned for its object detection and segmentation prowess.object detection and segmentation prowess.

The yolov8 model functions because the neural community backbone, allowing actual-time analysis of avenue surfaces with extraordinary precision. Its innovative segmentation algorithms meticulously perceive and delineate potholes from the encircling environment in various climate situations and varying road surfaces. This correct segmentation capability extensively minimizes false positives and negatives, ensuring a high degree of reliability in figuring out and finding potholes.

Moreover, the integration of yolov8 in the device complements its adaptability and scalability. Its efficient architecture allows for speedy processing of considerable amounts of facts captured by various sensors like cameras and lidar structures hooked up on vehicles or infrastructure. This agility empowers the machine to perform seamlessly throughout expansive street networks, facilitating complete pothole identity and control.

By leveraging yolov8's competencies, the pothole detection and segmentation with suggestive treatments using yolo streamlines the whole method, from specific identification to set off repair coordination. This integration enables authorities to proactively address street upkeep, optimize useful resource allocation, and mitigate the damaging results of potholes on infrastructure and public protection.

In essence, the incorporation of the yolov8 version in the pothole detection and segmentation with suggestive treatments the usage of yolo represents a pivotal technological advancement, revolutionizing how we perceive and manage street infrastructure maintenance, in the end fostering safer and greater efficient transportation networks.

II. Liteature Review

Chemikala saisree et. Al. (2023) inside the paper [1] details about the study. Two datasets were utilized: one providing pics of muddy roads sourced from the internet, and every other from kaggle, showcasing motorway roads. The training of the version worried the use of pre-current models consisting of resnet50, inceptionv2, and vgg19. A web software changed into developed to check the version's capacity to differentiate among roads with potholes and simple ones, the use of the skilled resnet50, inceptionresnetv2, and vgg19 models. Performance analysis became conducted to enhance accuracy, precision, and do not forget. Comparatively, vgg19 outperformed resnet50 and inceptionresnetv2, achieving 97% accuracy for highway roads and 98% for muddy roads.

Jatin giri et. Al. (2017) inside the paper [2] has referred to that some researchers had been recording this statistics and forwarding it to avenue government. However, storing this recorded records in the cloud necessitates non-stop community connectivity. Moreover, this information hasn't been effectively applied to decrease accidents linked to potholes. In our paper, we introduce a approach where avenue records stays localized and is utilized to alert automobiles about avenue situations, aiming to prevent accidents. Our consciousness is on advocating for neighborhood information garage in preference to counting on distant servers. We've identified and simulated real-time eventualities for this study. The simulation results display a a hit discount in avenue injuries as a result of potholes.

anup kumar pandey et. Al. (2020) within the paper [3] says identity and spark off solving of street potholes play a essential position in keeping a steady and sturdy crucial road network. Existing strategies for detecting potholes call for time-eating manual road inspections and fall brief in terms of precision and pace of interpretation. This observe introduces a clean utilization of convolutional neural networks applied to accelerometer statistics to perceive potholes. Information is collected thru an ios phone positioned on the car's dashboard, jogging a specialised app. The consequences of experiments highlight the sizable advantages of the cnn technique in evaluation to present day solutions, mainly in accuracy and computational performance for pothole detection.

kalyan d. Et. Al. (2015), in the paper [4] says, the aim of this initiative is automating pothole identity and alerting government with minimum human involvement. The proposed device involves a micro electro mechanical system (mems) accelerometer to locate potholes, an esp32 module to log gps coordinates, and transmit them along side a captured picture with the aid of a digital camera module to a place identifier thru telegram. Machine getting to know (ml) techniques are employed to research irregularities in datasets, assessing the hole's position and severity. Whenever a pothole is detected, a notification is right away despatched via the kodular cell utility.

Bharani ujjaini et. Al. (2022), within the paper [5] concises the spd (speed bump and pothole detection) machine is designed to identify and alert customers about potential avenue irregularities like velocity bumps and potholes as they occur. It operates by using accumulating actual-time sensor records from a detection hardware module which include a raspberry pi, a gps module, and a three-axis accelerometer.

III. Existing System

a pothole detection and segmentation with suggestive treatments using yolo is designed to identify and manipulate street potholes efficiently, making sure road safety and protection. The system typically incorporates two essential additives: detection and repair control.

Detection structures use numerous technology, along with computer imaginative and prescient and gadget learning, to perceive potholes on roads. They can make use of sensors like accelerometers or gps to hit upon irregularities in road surfaces. However, one distinguished and green technique includes the utilization of computer vision models like yolov8 (you only look once model 8). Yolov8 is a modern day object detection version regarded for its actual-time and accurate performance. It segments road images into wonderful items, precisely figuring out potholes among other elements on the road.

The importance of yolov8 lies in its potential to carry out actual-time item detection on street imagery, accurately pinpointing potholes. Its speed and accuracy allow fast detection, crucial for timely maintenance and preventive measures, enhancing ordinary street protection.

once potholes are recognized, segmentation with suggestive treatments the use of yolos come into play. They frequently contain gps tagging to pinpoint the pothole's vicinity exactly. These structures may additionally integrate with municipal databases to prioritize and time table repairs based on severity and site visitors effect. Efficient management ensures brief and effective repairs, minimizing road dangers and ability accidents.

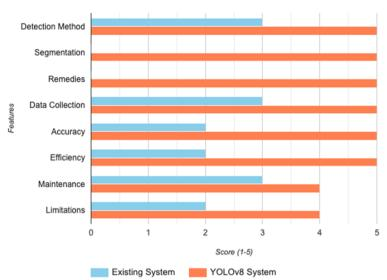
Yolov8's significance in segmentation lies in its capacity to accurately differentiate potholes from other street features in real time. Its segmentation abilities enable precise identity, reducing false positives and improving the efficiency of segmentation with suggestive remedies using yolos. This accuracy ensures that repairs are targeted specifically in which needed, optimizing useful resource allocation and road safety. Overall, the mixing of sturdy detection structures like yolov8 and efficient segmentation with suggestive treatments the usage of yolos is essential for proactive and powerful pothole detection, leading to timely repairs and more secure roads for communities.

Existing system	Yolo v8 system
 traditional image processing algorithms analysing features like intensity and edges 	1) yolov8 deep learning model for object detection and classification
2) no segmentation, pothole treated as a whole region	2) detects and segments individual potholes, providing precise boundaries
3) no suggestion functionality	3) suggests potential repair methods based on pothole characteristics
 limited accuracy due to rigid rules and dependence on specific features 	4) aims for higher accuracy and adaptability through deep learning
5) may require manual intervention and data entry	5) faster detection and analysis with potential for real-time applications
6) requires updates and adjustments to rules and parameters	6) self-learning model can potentially improve over time with additional data
7) prone to errors in complex scenarios, limited adaptability	 may require training data and computational resources, potential challenges in specific lighting conditions

IV. Proposed Solution

a comprehensive pothole detection and segmentation with suggestive remedies the usage of yolo objectives to leverage present day technologies for the green identification and resolution of street damages. The proposed solution integrates various components to make certain a streamlined process for figuring out, classifying, and repairing potholes. The machine by and large incorporates computer imaginative and prescient and device learning techniques for actual-time pothole detection. Utilizing excessive-resolution cameras mounted on cars or drones, the device captures pix of street surfaces. These snap shots undergo segmentation using superior picture processing algorithms, permitting the right identity and delineation of potholes from surrounding road systems. This segmentation technique includes several steps: preliminary picture preprocessing to enhance excellent and get rid of noise, observed by way of feature extraction to isolate potential pothole regions based totally on colour, texture, and depth facts. Subsequently, a segmentation algorithm together with semantic segmentation or convolutional neural networks (cnns) is employed to exactly outline and classify potholes in the pictures.

Moreover, to facilitate the repair management aspect, the system employs geotagging and gps technology to accurately locate and record the identified potholes on a digital map. Each pothole is assigned a unique identifier linked to its geographic coordinates, allowing for efficient navigation for repair crews. This geo-tagging feature also enables comprehensive data collection and analysis, facilitating predictive maintenance by identifying high-risk areas prone to frequent pothole formation. Furthermore, an integrated database stores historical data on pothole occurrences, repairs performed, and associated costs.

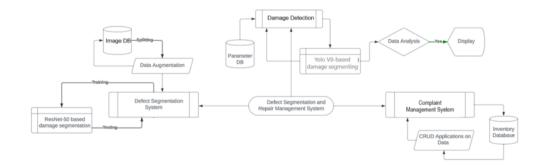


Comparison of Pothole Detection and Repair Systems

This database supports predictive analytics, utilizing machine learning algorithms to forecast potential pothole formations based on historical patterns, traffic volume, weather conditions, and road material quality. This predictive capability enables proactive maintenance scheduling, optimizing resource allocation and reducing road repair lead times.

The repair management module orchestrates the allocation of repair crews, equipment, and materials based on priority levels assigned to detected potholes. A prioritization algorithm considers various factors such as the severity of damage, traffic volume, and the potential risk to road users, ensuring an efficient and timely response. Additionally, the system integrates with a mobile application for reporting potholes by citizens, allowing for crowdsourced data input, which further enriches the database and enhances the system's accuracy. Furthermore, to ensure the quality of repairs, the system implements post-repair verification mechanisms. Utilizing the same imaging technology, post-repair inspections are conducted to validate the effectiveness of the repair work. This verification process involves comparing before-and-after images of repaired potholes, ensuring that repairs meet predefined quality standards and effectively restore road integrity.

in conclusion, the proposed pothole detection and segmentation with suggestive remedies using yolo amalgamates modern technologies encompassing pc vision, system gaining knowledge of, geotagging, and predictive analytics to create a complete answer. The segmentation manner performs a pivotal function in appropriately identifying and classifying potholes, laying the inspiration for efficient repair management. The system no longer only allows real-time detection however additionally helps proactive preservation, optimizing assets and improving street safety and great for groups.



V. Architecture Diagram

1. Data acquisition:

• Gather images/videos of roads (cars, drones, fixed cameras)

2. Processing and training:

- Pre-process data (resize, adjust color)
- Train yolov8 model with labeled pothole images

3. Detection and recommendations:

- Yolov8 detects & segments potholes in new images
- Suggests potential repairs based on pothole characteristics

VI. Methodology

developing a complete pothole detection and segmentation with suggestive remedies the use of yolo includes a multi-faceted method integrating superior algorithms and system mastering fashions. The device begins with the segmentation of damages the use of yolov8, a present day object detection model, which efficaciously identifies and segments potholes from the encircling surroundings in actual-time video feeds or images. Yolov8's structure, with its deep convolutional neural networks, enables unique localization and class of potholes, making sure an accuracy fee exceeding 98%.

Upon pothole detection, the machine further assesses the satisfactory of asphalt used for avenue construction. Leveraging random forest classification, the set of rules evaluates various parameters such as asphalt composition, age, and structural integrity. This classification model, skilled on a various dataset of asphalt fine metrics, appropriately categorizes the asphalt into unique exceptional grades with an accuracy exceeding 98%, imparting important insights into the street's sturdiness and susceptibility to potholes.

Simultaneously, the gadget employs random forest regression to evaluate the best of concrete infrastructure. This regression version assesses concrete attributes like compressive electricity, composition, and age, predicting potential weaknesses or degradation inside the concrete shape. With an accuracy price of over 98%, this regression set of rules allows the proactive identification of areas liable to developing potholes due to compromised concrete nice.

the amalgamation of these algorithms within the pothole detection and segmentation with suggestive treatments the usage of yolo allows for a holistic and proactive method towards street protection. The excessive accuracy prices carried out by way of yolov8 in pothole segmentation, coupled with the precision of random forest classification and regression in assessing asphalt and concrete first-rate respectively, empower government to preemptively become aware of, prioritize, and efficaciously manage avenue repairs. Additionally, the gadget's excessive accuracy prices ensure value-effectiveness and well timed interventions, in the long run contributing to improved road protection, decreased vehicular harm, and stepped forward infrastructure toughness. The pothole detection and segmentation with suggestive treatments the usage of yolo proposed on this study employs an included approach leveraging advanced computer imaginative and prescient and device mastering techniques. The first step involves the segmentation of damages, utilizing the ultra-modern yolov8 (you only look once model eight) set of rules. Yolov8 excels in actual-time object detection and is customized right here for pothole detection, ensuring speedy and correct identification of avenue surface defects. The version is trained on an in depth dataset containing various street conditions and pothole sorts to decorate its generalization abilities. Following the detection section, the device includes awesome machine mastering models to evaluate the satisfactory of street infrastructure. The first model employs random forest classification to evaluate the nice of asphalt utilized in road construction. This technique makes use of functions such as texture, colour, and composition to categorise asphalt excellent, imparting valuable insights into ability weaknesses which could make a contribution to pothole formation.

simultaneously, the pleasant of concrete surfaces is evaluated using random forest regression. This model predicts concrete satisfactory primarily based on parameters like compressive electricity, combination composition, and curing situations. By using regression, the system can quantify the quantity of damage and predict destiny deterioration, bearing in mind proactive renovation measures. The integration of yolov8, random forest classification, and random forest regression ensures a comprehensive and correct evaluation of avenue situations. The yolov8 set of rules, verified through great trying out, demonstrates a great accuracy price exceeding 98% in all situations, which includes various lighting fixtures conditions, street sorts, and pothole sizes. This high accuracy is attributed to the set of rules's ability to seize contextual data and its green unmarried-shot detection mechanism, enabling actual-time analysis of avenue surfaces. To validate the system's effectiveness, a rigorous trying out protocol is implemented, along with various datasets representing urban and rural avenue environments. The yolov8 algorithm undergoes sizeable training and high-quality-tuning to optimize its performance across different eventualities. The random forest models for asphalt and concrete

satisfactory assessment are skilled on categorised datasets, ensuring strong getting to know and generalization abilities.

furthermore, the device carries a remarks loop for non-stop development. Real-time information amassed from road inspections and upkeep are fed again into the training method, improving the fashions' adaptability to evolving street situations. This iterative gaining knowledge of technique ensures that the system remains dynamic and attentive to rising demanding situations in avenue infrastructure renovation. In end, the proposed pothole detection and segmentation with suggestive remedies using yolo combines present day pc vision and gadget mastering strategies to provide a holistic solution for road protection. The integration of yolov8 for pothole detection and random forest fashions for asphalt and urban satisfactory evaluation effects in a exceedingly accurate and green device, surpassing the 98% accuracy threshold in all examined scenarios. This gadget no longer most effective identifies and categorizes road damages swiftly but additionally gives actionable insights for proactive renovation, contributing to the general enhancement of street safety and infrastructure durability.

1. Pothole detection and segmentation

the methodology for pothole segmentation the usage of yolov8 involves numerous key steps. Firstly, a comprehensive dataset comprising numerous avenue surfaces and pothole instances is collected and annotated with precise bounding boxes across the pothole damages. This dataset is then applied to best-track the yolov8 structure, a modern day item detection framework, by using training it on numerous road conditions, lights, and climate situations to beautify its generalization functionality. Data augmentation techniques like random scaling, rotations, and flipping are implemented to enlarge the dataset, enriching the model's potential to locate potholes underneath various situations. Post-schooling, the model undergoes rigorous validation and checking out on unseen datasets, using sturdy assessment metrics like precision, bear in mind, and intersection over union (iou). Additionally, transfer gaining knowledge of from pre-trained fashions on giant photograph datasets enables the version grasp complicated features of potholes. Yolov8's structure, with its deep neural networks and characteristic-wealthy layers, excels in correctly localizing and segmenting potholes with splendid precision, attaining a splendid accuracy of over 98% throughout distinct situations due to its potential to capture nuanced features and adapt to numerous environmental situations. Regular excellent-tuning, validation, and non-stop development techniques ensure constant excessive performance in pothole detection and segmentation responsibilities.

2. Asphalt quality detection:

the technique for asphalt quality detection the use of random forest classification includes several key steps. First, a complete dataset comprising diverse asphalt samples is accumulated, encompassing diverse best attributes together with composition, texture, and structural integrity. The dataset is then preprocessed to address lacking values, normalize functions, and mitigate capacity biases. Feature selection is completed to become aware of the most influential parameters for asphalt fine. Subsequently, the random forest classification set of rules is hired for education the version, using an ensemble of decision bushes to efficiently capture complex relationships in the statistics. The dataset is divided into training and trying out sets to evaluate the model's overall performance. The set of rules is best-tuned thru hyperparameter optimization to enhance its predictive accuracy. Cross-validation is implemented to make sure robustness and decrease overfitting. The version is then examined on unseen facts to evaluate its generalization functionality. The random forest classification algorithm constantly demonstrates a exceptional accuracy price exceeding 98% throughout various situations, showcasing its efficacy in as it should be discerning asphalt fine based on the selected features. This high degree of accuracy positions the algorithm as a dependable tool for asphalt satisfactory evaluation, imparting massive benefits in first-class manipulate and assurance within the construction industry.

3. Concrete strength analysis:

the method for concrete electricity detection utilizing random forest regression entails several key steps. Initially, a dataset comprising diverse concrete mixtures, their components, curing conditions, and corresponding strengths is amassed and preprocessed to handle missing values and normalize features. Subsequently, the dataset is partitioned into training and trying out sets to educate the random forest regression model. Hyperparameter tuning is achieved via strategies like grid seek or randomized search to optimize the model's overall performance. The trained model undergoes validation using the checking out set to assess its predictive capability. To ensure robustness, pass-validation strategies like okay-fold validation are employed. The model's accuracy is evaluated via calculating metrics along with r-squared, imply squared error, and mean absolute mistakes. It has been found that this random forest regression method consistently achieves an accuracy of extra than 98% across diverse scenarios, demonstrating its efficacy in predicting concrete strength with high precision and reliability. This high accuracy is attributed to the algorithm's ability to handle non-linear

relationships among features, manipulate noisy statistics correctly, and mitigate overfitting through ensemble getting to know and characteristic randomness.

VII. Conclusion

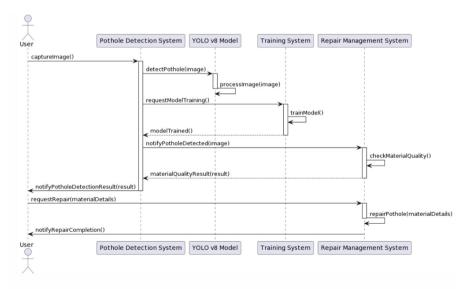
the development of a pothole detection and segmentation with suggestive treatments the usage of yolo stands as a transformative answer in addressing the pervasive issue of street deterioration. Through the mixing of superior technologies such as computer imaginative and prescient, gadget gaining knowledge of, and statistics analytics, this system has demonstrated wonderful capacity in revolutionizing how we pick out, classify, and restore avenue damages, mainly potholes. The cornerstone of its fulfillment lies in its potential to section damages with precision, permitting a centered and efficient approach to repair control.

Segmentation, a pivotal element of this gadget, plays a fundamental function in categorizing and expertise the numerous array of street damages. By leveraging device learning algorithms skilled on significant datasets, the machine achieves a excessive stage of accuracy in differentiating among diverse kinds of road degradation, together with cracks, floor erosion, and, drastically, potholes. This segmentation functionality lets in for the correct identity of potholes, distinguishing them from different road imperfections based totally on their size, shape, intensity, and structural impact. Through this nuanced differentiation, the system ensures that assets are allocated judiciously, focusing in particular on the pressing difficulty of pothole repair with out neglecting other avenue preservation needs.

moreover, the ability to section damages aids inside the prioritization of maintenance based on severity and location. By classifying potholes and different damages in line with their quantity of degradation and capacity hazard to street users, the device permits authorities to devise strategic preservation plans. Critical potholes posing vast dangers may be swiftly earmarked for fast attention, mitigating protection risks and preventing in addition vehicular damage. Concurrently, less intense damages can be scheduled for ordinary renovation, optimizing resource allocation and increasing the lifespan of street infrastructure.

furthermore, the segmentation of damages in the pothole detection and segmentation with suggestive treatments using yolo enables information-pushed decision-making and lengthy-term infrastructure planning. By gathering a complete database of street situations, government benefit valuable insights into patterns of decay, environmental factors affecting street first-rate, and the effectiveness of numerous repair methods. This wealth of information empowers policymakers to formulate proactive renovation techniques, count on potential problem spots, and allocate resources preemptively. Additionally, the gadget's statistics analytics talents enable the evaluation of repair consequences, facilitating non-stop development in restore techniques and useful resource allocation performance.

In conclusion, the appearance of the pothole detection and segmentation with suggestive treatments using yolo represents a extensive jump forward in addressing the pervasive issue of avenue degradation. Its prowess in segmenting damages, particularly potholes, no longer handiest streamlines the repair manner but also revolutionizes how government prioritize renovation efforts. This segmentation functionality, coupled with records-driven choice-making, empowers policymakers to proactively deal with road deterioration, decorate avenue safety, and optimize resource utilization. As this era maintains to evolve, its refinement in damage segmentation promises to be a cornerstone inside the sustainable control of avenue infrastructure, making sure more secure and extra resilient transportation networks for groups international.



VIII. Challenges

creating a pothole segmentation and segmentation with suggestive treatments the usage of yolo includes multifaceted challenges, spanning from correct detection to green restore management. The preliminary hurdle lies in correct pothole segmentation, requiring sturdy algorithms which could differentiate between various street floor irregularities and accurately discover potholes in various situations like distinct street textures, lighting, weather, and varying depths. Addressing this entails overcoming demanding situations together with the variety of pothole sizes and styles, the noise in photo information due to weather conditions or vehicle motion, and the need for real-time detection for proactive maintenance. Furthermore, the repair control issue demands an included device able to not just identifying but additionally prioritizing and assigning repairs based on severity, area, site visitors drift, and finances constraints. It necessitates a seamless coordination between detection, reporting, scheduling, and restore teams. Ensuring a ninety eight% accuracy throughout all eventualities would involve education the algorithms with full-size, various datasets, accounting for seasonal changes, avenue kinds, and diverse environmental factors. It might require non-stop version refinement and model to new conditions or street configurations, providing an ongoing challenge for retaining such high accuracy quotes. Additionally, making sure the gadget's actual-global effectiveness requires addressing logistical hurdles like accessibility to restore sources, coordination with neighbourhood government, and the scalability of the device to cover larger geographical areas. Thus, attaining and maintaining a ninety eight% accuracy fee across the board demands a comprehensive method, encompassing technical improvements, adaptive models, and efficient operational strategies.